

CA	SS	COU	JNT 1 E N	Y

### Highway Department

Superintendent

TO: **Cass County Commission** Jason Benson, County Engineer FROM: Jason Benson, P.E. **County Engineer** DATE: February 27, 2023 Thomas B. Soucy, P.E. **Deputy County Engineer** SUBJECT: Consent agenda topic for March 6, 2023 Commission Meeting: Ben Saucke - Subdivision Plat Blaine Laaveg

> Cass County acquired several flood acquisition properties following the 2011 flood in the Quam's Addition Subdivision near the intersection of Cass Highway 17 and 19th Ave N. Ben Saucke has recently purchased four smaller lots near adjacent to our County owned flood properties. Mr. Saucke has communicated with me his desire to build on these lots and has worked in a very open manner to replat his lots.

> Mr. Saucke has purchased four 1/3 acre lots with a platted street between the north two lots and the south two lots. He is requesting a replat of this area to consolidate his four lots into one lot and vacate the street between the lots to make one larger, 1.4-acre lot. Since this land is within the West Fargo extraterritorial area, Mr. Saucke has gone through the West Fargo Planning Commission for approval of the replat. He has also worked with Reed Township.

> Since this plat includes the two Cass County lots immediately west of Ben Saucke's four lots, Cass County is a signatory on this plat. This plat does not adversely impact the Cass County lots.

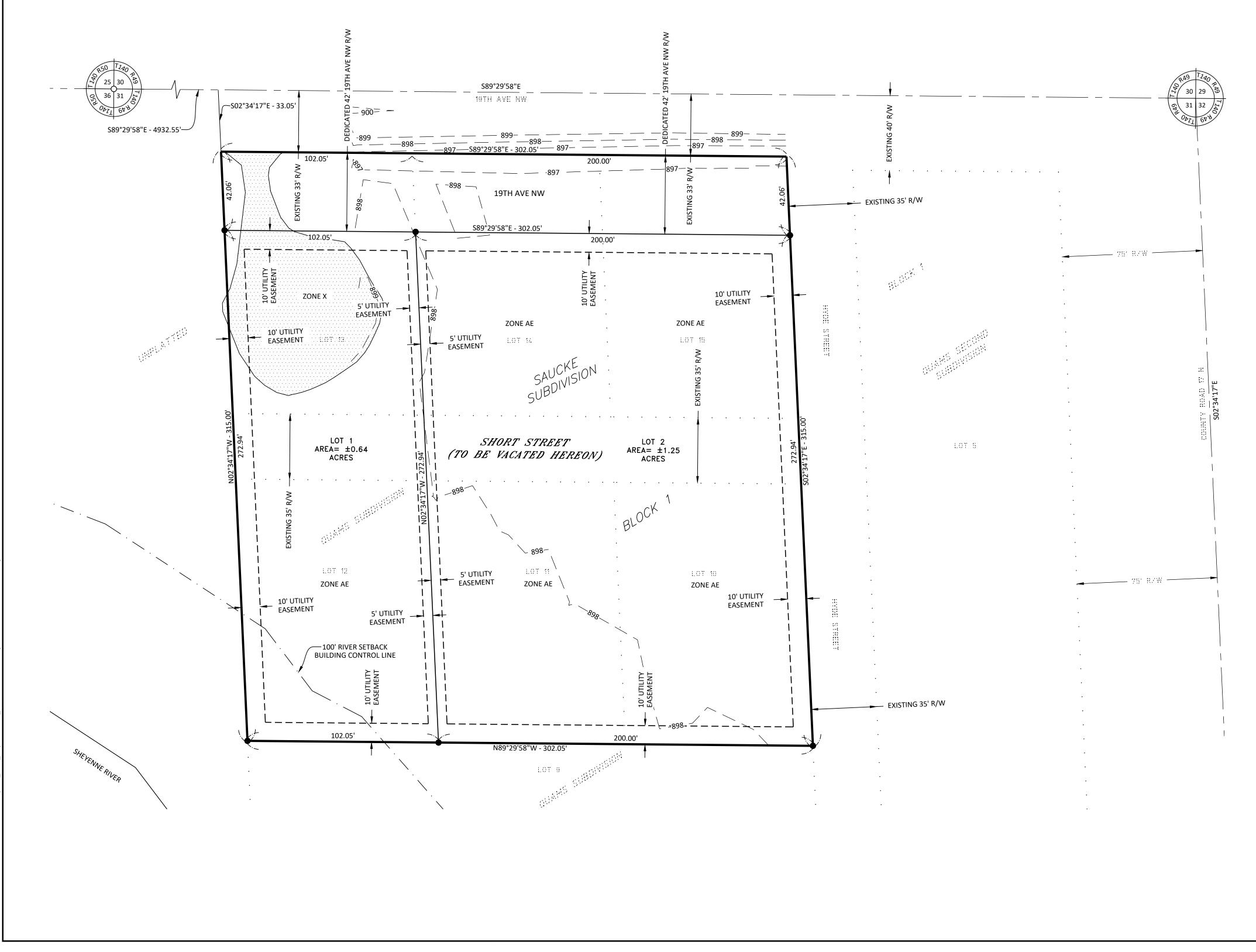
> I am recommending that the Commission approve this plat and authorize the Commission Chair to sign the plat.

#### **SUGGESTED MOTION:** AUTHORIZE CHAIRMAN SIGN THE SAUCKE SUBDIVISION PLAT.

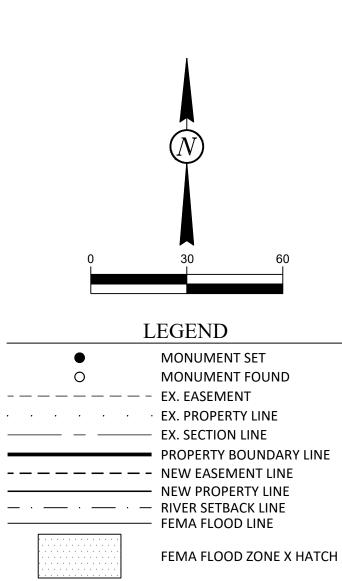
1201 Main Avenue West West Fargo, North Dakota 58078-1301

701-298-2370 Fax: 701-298-2395 J:\Admin-Eng\Commission Corrsp\2023 Commission Correspondence\Ben Saucke - WF Subdiv Plat\Consent Memo for Ben Saucke - Subdivision Plat.doc

A REPLAT OF LOTS 10, 11, 12, 13, 14, AND 15 OF QUAMS SUBDIVISION AND ALL OF VACATED SHORT STREET OF QUAMS SUBDIVISION IN THE EXTRATERRITORIAL JURISDICTION OF THE CITY OF WEST FARGO, CASS COUNTY, NORTH DAKOTA



# SAUCKE SUBDIVISION



#### SURVEY INFORMATION

BASIS OF BEARING: ASSUMED NORTH LINE OF SECTION 31, TOWNSHIP 150 NORTH, RANGE 49 WEST - S89°29'58"E VERTICAL DATUM: NAVD88

#### NOTES

- BASE FLOOD ELEVATION FOR ZONE AE 1% ANNUAL FLOOD CHANCE IS 899.00' NAVD 88 DATUM BASED ON FEMA FIRM MAP NO. 38017C0759G, WITH AN EFFECTIVE DATE OF JANUARY 16, 2015, FOR COMMUNITY NO. 380024.
  ALL DISTANCES SHOWN ARE HORIZONTAL DISTANCES.
- 3. CASS COUNTY ELECTRIC COOPERATIVE EASEMENTS AFFECTING HEREON DOC. #445866 AND #448266 ARE UNDEFINED IN LOCATION AND WIDTH.

#### FOR RECORDING PURPOSES ONLY

## A REPLAT OF LOTS 10, 11, 12, 13, 14, AND 15 OF QUAMS SUBDIVISION AND ALL OF VACATED SHORT STREET OF QUAMS SUBDIVISION IN THE EXTRATERRITORIAL JURISDICTION OF THE CITY OF WEST FARGO, CASS COUNTY, NORTH DAKOTA

#### **OWNERS' CERTIFICATE**

WE, THE UNDERSIGNED, DO HEREBY CERTIFY THAT BENJAMIN SAUCKE IS THE OWNER OF LOT 2, BLOCK 1, OF "SAUCKE SUBDIVISION" IN THE EXTRATERRITORIAL JURISDICTION OF THE CITY OF WEST FARGO, A REPLAT OF LOTS 10, 11, 12, 13, 14, AND 15 OF QUAMS SUBDIVISION TO THE COUNTY OF CASS, NORTH DAKOTA AND THAT CASS COUNTY IS THE OWNER OF LOT 1, BLOCK 1 OF "SAUCKE SUBDIVISION" IN THE EXTRATERRITORIAL JURISDICTION OF THE CITY OF WEST FARGO, A REPLAT OF LOTS 10, 11, 12, 13, 14, AND 15 OF QUAMS SUBDIVISION TO THE COUNTY OF CASS, NORTH DAKOTA. SAID TRACT OF LAND COTAINS 1.89 ACRES, MORE OR LESS AND IS SUBJECT TO EASEMENTS AND RIGHTS OF WAY OF RECORD.

THAT WE HAVE CAUSED IT TO BE PLATTED INTO LOTS AND BLOCKS AS SHOWN BY SAID PLAT AND CERTIFICATE OF COLE A. NESET, REGISTERED LAND SURVEY, AND THAT THE DESCRIPTION AS SHOWN IN THE CERTIFICATE OF THE REGISTERED LAND SURVEYOR IS CORRECT. SAID SAUCKE SUBDIVISION CONSISTS OF 2 LOTS AND 1 BLOCK, AND CONTAINS 1.89 ACRES, MORE OR LESS, AND IS SUBJECT TO RESTRICTIONS, RESERVATIONS AND RIGHTS-OF-WAY OF RECORD, IF ANY. WE HEREBY DEDICATE TO THE PUBLIC FOR PUBLIC USE, ALL STREETS AND EASEMENTS AS SHOWN ON THE PLAT.

BY:		
BENJAMIN SAUCKE		
LOT 2, BLOCK 1		
STATE OF NORTH DAKOTA	)	
	)SS	
COUNTY OF CASS	)	

ON THIS DAY OF , 2023, BEFORE ME, A NOTARY PUBLIC WITHIN AND FOR SAID COUNTY AND STATE, PERSONALLY APPEARED BENJAMIN SAUCKE, TO ME KNOWN BE THE PERSON DESCRIBED IN AND WHO EXECUTED THE FOREGOING INSTRUMENT AND ACKNOWLEDGED THAT HE EXECUTED THE SAME AS HIS FREE ACT AND DEED.

NOTARY PUBLIC, COUNTY: CASS	STATE: NORTH DAKOTA
CASS COUNTY	

)SS

BY:	
JASON BENSON, CASS COUNTY ENGINEER	
CASS COUNTY, NORTH DAKOTA	
OWNER: LOT 1, BLOCK 1	

STATE OF NORTH DAKOTA	
COUNTY OF CASS	

ON THIS DAY OF , 2023, BEFORE ME, A NOTARY PUBLIC WITHIN AND FOR SAID COUNTY AND STATE, PERSONALLY APPEARED JASON BENSON, TO ME KNOWN BE THE COUNTY ENGINEER OF CASS COUNTY, NORTH DAKOTA THAT IS DESCRIBED IN AND WHO EXECUTED THE FOREGOING INSTRUMENT AND ACKNOWLEDGED THAT HE EXECUTED THE SAME ON BEHALF OF CASS COUNTY.

NOTARY PUBLIC, COUNTY: CASS STATE: NORTH DAKOTA

#### WEST FARGO CITY COMMISSION APPROVAL

THIS PLAT IN THE CITY OF WEST FARGO IS HEREBY APPROVED THIS \_\_\_\_\_ DAY OF\_\_\_\_\_ 2023.

**BERNIE L. DARDIS** PRESIDENT, BOARD OF CITY COMMISSIONERS

TINA FISK CITY AUDITOR

STATE OF NORTH DAKOTA

COUNTY OF CASS

ON THIS DAY OF , 2023, BEFORE ME, A NOTARY PUBLIC WITHIN AND FOR SAID COUNTY AND STATE, PERSONALLY APPEARED BERNIE L. DARDIS, PRESIDENT OF THE BOARD OF CITY COMMISSIONERS OF THE CITY OF WEST FARGO, AND TINA FISK, CITY AUDITOR OF THE CITY OF WEST FARGO, TO ME KNOWN BE THE PERSONS DESCRIBED IN AND WHO EXECUTED THE FOREGOING INSTRUMENT AND ACKNOWLEDGED THAT THEY EXECUTED THE SAME ON BEHALF OF THE CITY OF WEST FARGO.

NOTARY PUBLIC, COUNTY: CASS STATE: NORTH DAKOTA

)SS

#### SURVEYORS CERTIFICATE

I, COLE A. NESET, REGISTERED LAND SURVEYOR UNDER THE LAWS OF THE STATE OF NORTH DAKOTA, DO HEREBY CERTIFY THAT I HAVE SURVEYED AND PLATTED THE PROPERTY DESCRIBED ON THIS PLAT AS "SAUCKE SUBDIVISION" IN THE EXTRATERRITORIAL JURISDICTION OF THE CITY OF WEST FARGO, A REPLAT OF LOTS 10, 11, 12, 13, 14, AND 15 OF QUAMS SUBDIVISION, AND ALL OF VACATED SHORT STREET OF QUAMS SUBDIVISION TO THE COUNTY OF CASS, NORTH DAKOTA. THAT THIS PLAT IS A CORRECT REPRESENTATION OF SAID SURVEY; THAT ALL DISTANCES ARE SHOWN CORRECTLY ON SAID PLAT IN FEET AND HUNDREDTHS OF A FOOT; THAT ALL MONUMENTS HAVE BEEN SET IN THE GROUND AS SHOWN; AND THAT THE EXTERIOR BOUNDARY LINES ARE CORRECTLY DESIGNATED. DATED THIS DAY OF , 2023.

COLE A. NESET, REGISTERED LAND SURVEYOR ND REG. NO. 7513

STATE OF NORTH DAKOTA

COUNTY OF CASS

ON THIS DAY OF , 2023, BEFORE ME, A NOTARY PUBLIC WITHIN AND FOR SAID COUNTY AND STATE, PERSONALLY APPEARED COLE A. NESET, REGISTERED LAND SURVEYOR, TO ME KNOWN TO BE THE PERSON DESCRIBED IN AND WHO EXECUTED THE FOREGOING INSTRUMENT AND ACKNOWLEDGED THAT HE EXECUTED THE SAME AS HIS FREE ACT AND DEED.

NOTARY PUBLIC, COUNTY: CASS STATE: NORTH DAKOTA

# SAUCKE SUBDIVISION

CITY ENGINEER'S APPROVA
-------------------------

THIS PLAT IN THE CITY OF WEST FARGO IS HEREBY APPROVED THIS DAY OF

DAN HANSON	
CITY ENGINEER	

STATE OF NORTH DAKOTA

COUNTY OF CASS

, 2023, BEFORE ME, A NOTARY PUBLIC WITHIN AND FOR SAID COUNTY AND STATE, PERSONALLY ON THIS DAY OF APPEARED, DAN HANSON, WEST FARGO CITY ENGINEER, TO ME KNOWN TO BE THE PERSON DESCRIBED IN AND WHO EXECUTED THE FOREGOING INSTRUMENT AND ACKNOWLEDGED THAT HE EXECUTED THE SAME AS CITY ENGINEER.

NOTARY PUBLIC, COUNTY:CASS STATE: NORTH DAKOTA

#### CITY ATTORNEY APPROVAL

I HEREBY CERTIFY THAT PROPER EVIDENCE OF TITLE HAS BEEN EXAMINED BY ME, AND I APPROVE THE PLAT AS TO FORM AND EXECUTION THIS \_\_\_\_\_DAY OF\_\_\_\_\_ 2023.

JOHN T. SHOCKLEY WEST FARGO CITY ATTORNEY

STATE OF NORTH DAKOTA

COUNTY OF CASS

ON THIS DAY OF , 2023, BEFORE ME, A NOTARY PUBLIC WITHIN AND FOR SAID COUNTY AND STATE, PERSONALLY APPEARED JOHN T. SHOCKLEY, TO ME KNOWN TO BE THE PERSON DESCRIBED IN AND WHO EXECUTED THE FOREGOING INSTRUMENT AND ACKNOWLEDGED THAT HE EXECUTED THE SAME AS CITY ATTORNEY.

NOTARY PUBLIC, COUNTY: CASS STATE: NORTH DAKOTA

155

WEST FARGO PLANNING COMMISSION APPROVAL

THIS PLAT IN THE CITY OF WEST FARGO IS HEREBY APPROVED THIS DAY OF

JOSEPH F. KOLB CHAIRMAN PLANNING COMMISSION

STATE OF NORTH DAKOTA

COUNTY OF CASS

ON THIS DAY OF , 2023, BEFORE ME, A NOTARY PUBLIC WITHIN AND FOR SAID COUNTY AND STATE, PERSONALLY APPEARED JOSEPH F. KOLB, CHAIRMAN OF THE WEST FARGO PLANNING COMMISSION THAT IS DESCRIBED IN AND WHO EXECUTED THE FOREGOING INSTRUMENT AND ACKNOWLEDGED THAT HE EXECUTED THE SAME ON BEHALF OF THE WEST FARGO PLANNING COMMISSION.

NOTARY PUBLIC, COUNTY: CASS STATE: NORTH DAKOTA

)SS

)

2023.

2023.

#### FOR RECORDING PURPOSES ONLY

# QUAMS SECOND SUBDIVISION A REPLAT OF PART OF QUAMS SUBDIVISION SECTION 31 TOWNSHIP 140 NORTH RANGE 49 WEST CASS COUNTY-NORTH DAKOTA

### OWNERS DESCRIPTION AND DEDICATION

KNOW ALL MEN BY THESE PRESENTS, that Maynard C. Scheidegger and Sandra J. Scheidegger, husband and wife, whose address is 1710 Hyde Street, West Fargo, North Dakota, 58078; Arnold E. Berg and Averil K. Berg, husband and wife, whose address is 1706 Hyde Street, West Fargo, North Dakota, 58078; Gordon L. Hanson and Janice F. Hanson, husband and wife, whose address is 1610 Hyde Street, West Fargo, North Dakota, 58078; Howard S. Smedshammer and Harriet F. Smedshammer, husband and wife, whose address is 1602 Hyde Street, West Fargo, North Dakota, 58078; and K and R. Investments a partnership consisting of Robert F. Quaife and Kathleen A. Quaife husband and wife, whose address is 59 South Woodcrest Drive, Fargo, North Dakota, 58102; as owners of a tract of land situated in the Northeast Quarter of Section 31, Township 140 North, Range 49 West of the 5th P.M., Cass County, North Dakota more particularly described as follows:

All of Lots 1 through 7 and the South one-half of Lot 8, together with Lots 16 through 27 less the east 25 feet of Quam's Subdivision, as recorded in the Register of Deeds Office, Cass County, North Dakota. Said tract contains <u>6.53</u> acres more or less.

Said owners have caused the above described tract of land to be surveyed and platted as Quams Second Subdivision in the County of Cass, State of North Dakota.

By: Maynard C. Scheideger, OWNER By: Sandra J. SCHEIDEGGER, OWNER

State of North Dakota County of Cass

On this <u>2</u> day of <u>May</u>, 1994, before me, a notary public with and for said County, personally appeared Maynard C. Scheidegger and Sandra J. Scheidegger, husband and wife, to me known to be the same person(s) described in and who executed the same as a free act and deed.

Verna L. Mangin Notary Public

Street North, Fargo, ND 58102 By: Loane danson asst

State of North Dakota County of Cass

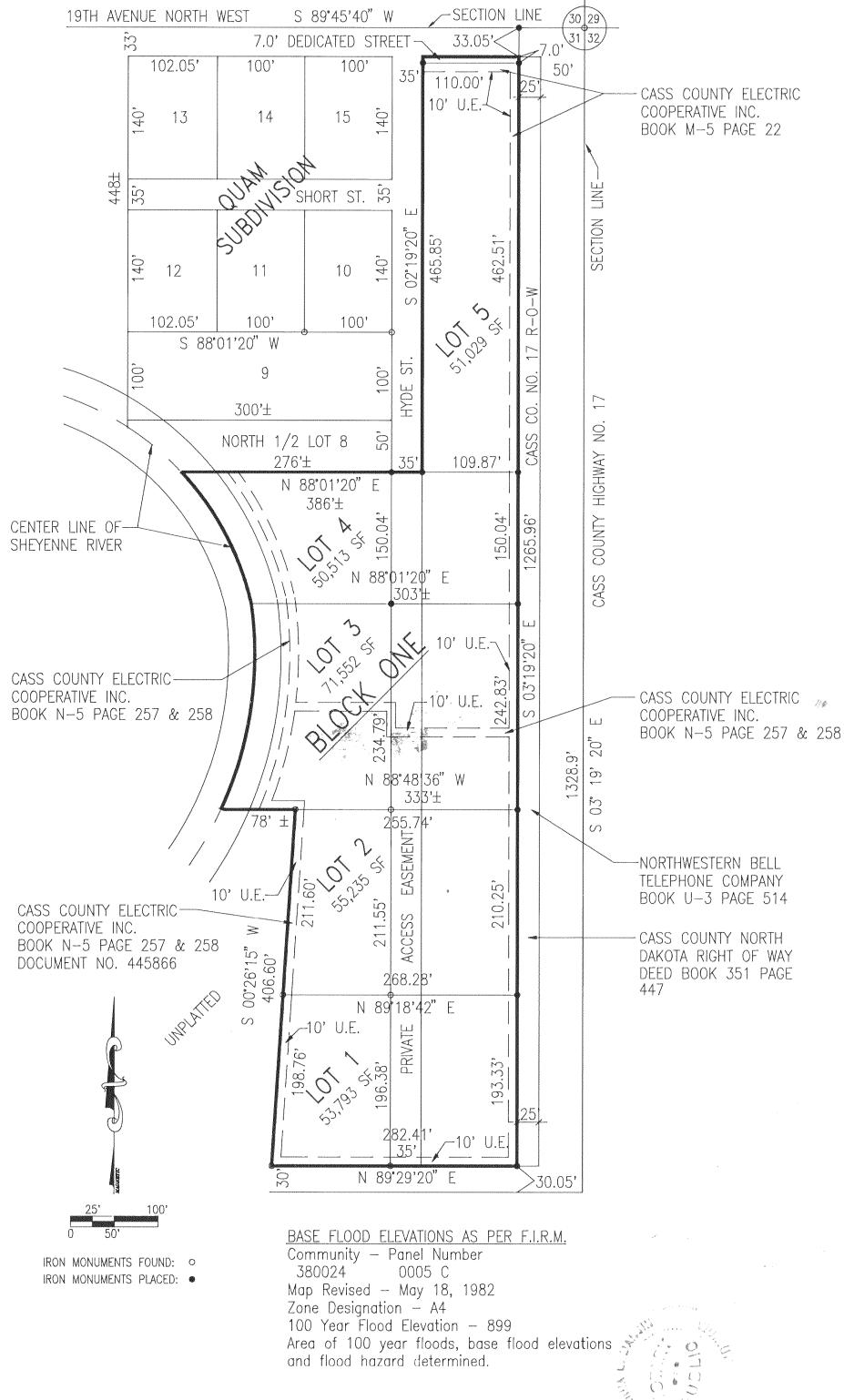
On this <u>6</u> day of <u>May</u>, 1994, before me, a notary public with and for said County, personally appeared <u>forme Blancen</u> to me known to be the same person described in and who executed the same as a free act and deed.

Southwest, Fargo, ND 58103

State of North Dakota County of Cass

On this <u>6</u> day of <u>May</u>, 1994, before me, a notary public with and for said County, personally appeared <u>Cherry Hilderblanc</u> to me known to be the same person described in and who<sup>0</sup> executed the same as a free act and deed.

Danna L. Mulan Notary Public My commission expires <u>3-30-98</u>



OWNERS OF LOT 7 AND THE SOUTH ONE-HALF OF LOT 8

Maynard C. Scheidegger and Sandra J. Scheidegger, husband and wife, whose address is 1710 Hyde Street, West Fargo, North Dakota, 58078

Notary Public Vertica L. Manual Notary Public, STATE OF NORTH DAMORA My commission expires 7-20-94 My Commission Expires 2014 20 1094

First lien holder Metropolitan Federal Savings and Loan Association, 215 5th

Barfara J. Clow Notary Public My commission expires Nov. 13, 1997 Notary Public State OF NORTH DAKOTA My Commission Expires NOV. 13, 1997

Mortage holder AVCO Financial Services of North Dakota, 3301 13th Avenue

By: Charge A ide Iroud

OWNERS OF LOTS 5 AND 6 Arnold E. Berg and Averil K. Berg, husband and wife, whose address is 1706 Hyde Street, West Fargo, North Dakota 58078.

By: <u>Arnold</u> E. Berg, OWNER

Averil K. Berg

State of North Dakota County of Cass

On this <u>3</u> day of <u>May</u>, 1994, before me, a notary public with and for said County, personally appeared Arnold E. Berg and Averil K. Berg, husband and wife, to me known to be the same person(s) described in and who executed the same as a free act and deed.

Verna L. Mangin Notary Public 7/20/94

My commission expires

VERNA L. MANGIN Tony Public, STATE OF NORTH DAMOTA My Commencion Explices JULY 20, 1994

OWNERS OF LOTS 3 AND 4 Gordon L. Hanson and Janice F. Hanson, husband and wife, whose address

is 1610 Hyde Street, West Fargo, North Dakota 58078. By: John J Vancon GORDON L. HANSON, OWNER JANIGE F. HANSON, OWNER

State of North Dakota

County of Cass

On this day of <u>May</u>, 1994, before me, a notary public with and for said County, personally appeared Gordon L. Hanson and Janice F. Hanson, husband and wife, to me known to be the same person(s) described in and who executed the same as a free act and deed.

Akanan Schacher Notary Public 9-6-97 SHARON SCHACHER Notary Public, STATE OF NORTH DAKOT My Commission Expres SEPT 6, 1997 My commission expires

First lien holder First National Bank North Dakota, 325 Broadway, Fargo, North Dakota 58102

Diffammention

State of North Dakota

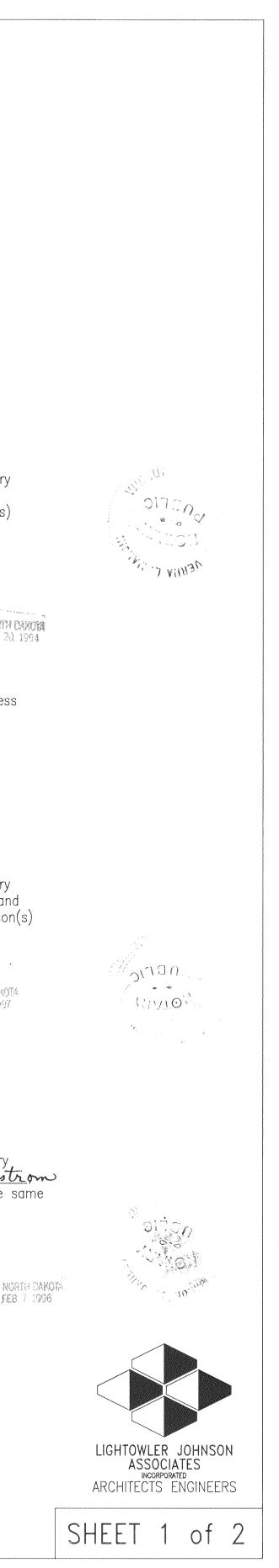
County of Cass

On this  $\underline{/3}^{\underline{\#}}$  day of  $\underline{May}$ , 1994, before me, a notary public with and for said County, personally appeared  $\underline{O.N. Hammerstrom}$ to me known to be the same person described in and who executed the same as a free act and dead. Larox. Notary Public

My commission expires


CAROL G. GAHLEY Notary Public, STATE OF NORTH DAKOTA My Commission Expires FEB. 7 1996





### SURVEYOR'S CERTIFICATE AND ACKNOWLEDGEMENT

I, Thomas W. Berge, Registered Professional Land Surveyor, in and for the State of North Dakota, hereby certify that I have made a survey of the above described property and that the attached plat is a true and correct representation of said survey to the best of my knowledge and belief.



State of North Dakota

County of Cass

On this <u>29</u><sup>c</sup> day of <u>April</u>, 1994, before me, a notary public with and for said County, personally appeared Thomas Berge, to me known to be the person described in and who executed the same as a free act and deed.

Collette D. Garstad Notary Public

My commission expires \_\_\_\_\_9-9-94

COLLETTE D. JERSTAD Notary Public, State of North Dakota My Commission Expires Sept. 9, 1994 NOTION STATE COMPANY AND COMPANY AND CONTRACT OF LARS CILIELS VEATUR

## QUAMS SECOND SUBDIVISION A REPLAT OF PART OF QUAMS SUBDIVISION RANGE 49 WEST SECTION 31 TOWNSHIP NORTH 140 CASS COUNTY-NORTH DAKOTA

#### OWNERS OF LOT 1 AND 2

Howard S. Smedshammer and Harriet F. Smedshammer, husband and wife, whose address is 1602 Hyde Street, West Fargo, North Dakota 58078

y - June A. Amedohamman arriet I. Amedshammer

State of North Dakota

County of Cass

On this <u>2</u> day of <u>May</u>, 1994, before me, a notary public with and for said County, personally appeared Howard S. Smedshammer and Harriet F. Smedshammer, husband and wife, to me known to be the same person(s) described in and who executed the same as a free act and deed.

Verna L. Mangin Notary Public 7-20-94 My commission expires \_\_\_\_

Mortage holder Gate City Federal Savings Bank, 500 Second Avenue North, Fargo, North Dakota 58102

Percen By: Acces

State of North Dakota County of Cass

On this <u>13th</u> day of <u>May</u>, 1994, before me, a notary public with and for said County, personally appeared <u>ROBERT D. ANDERSO</u> to me known to be the same person described in and who executed the same as a free act and deed.

June E Vern tory Public commission expires <u>Notary Public, STATE OF NORTH DAKOTA</u> My Commission Expires SEPT. 11, 199

OWNERS OF LOTS 16 - 27 less the east 25 feet

K and R Investments a partnership consisting of Robert F. Quaife and Kathleen A Quaife, husband and wife, whose address is 59 South Woodcrest Drive, Fargo, North Dakota 58102.

Robert F. QUAIFE, PARTNE By: Kathlien A. Quaife KATHLEEN A. QUAIFE, PARTNER By:

State of North Dakota County of Cass

On this 6th day of May \_\_\_\_, 1994, before me, a notary public with and for said County, personally appeared Robert F. Quaife and Kathleen A. Quaife, husband and wife, to me known to be the same partners of K and R Investments and who executed the same as such partners.

9-6-91 My commission expires

SHAREN DERALHEN Notary Ander Anti- OF NORTH DAKOTA Mental Provider Exercise Study 8, 1997



NT: MA E: 脱水的切開 Notes and Control of NORTH DANUER Notes and the control of NORTH DANUER

WEST FARGO PLANNING COMMISSION APPROVAL

Approved by the West Fargo Planning Commission this <u>14th</u> day of <u>tebruary</u> 1994,

Varia X ch man Chairman, David Stedman

State of North Dakota

County of Cass

On this <u>5</u><sup>th</sup> day of <u>May</u>, 1994, before me, a notary public with and for said County, personally appeared DAVID STEDMAN, to me known to be the Chairman of West Fargo Planning Commission and who executed the same on behalf of the city of West Fargo Planning/Commission.

Maron Schacher Notary Public My commission expires 9-6-97 Notary Public. STATE OF NORTH DANDTA

WEST FARGO CITY COMMISSION APPROVAL Approved by the West Fargo City Commission this <u>and</u> day of May 1994,

Florenz Bjornson, President Thichael Andred

Michael D. McLeod, City Auditor

State of North Dakota

County of Cass

On this <u>5</u><sup>th</sup> day of <u>May</u>, 1994, before me, a notary public with and for said County, personally appeared FLORENZ BJORNSON, & MICHAEL MCLEOD, to me known to be the president and auditor respectively of the city of West Fargo who executed the same on behalf of the city of West Fargo,

Notary Public Schacher

9-6-97 My commission expires \_\_\_\_

WEST FARGO CITY ENGINEER APPROVAL Approved by the West Fargo City Engineer this 18th R. MOG of MIRY 1994,

Dellow Moore

PROFESSIONAL ENGINEER LAND SURVEYOR 197

SHARON SCHACHER

NOTARY PUBLIC, STATE OF NORTH DAKOTA

My Commission Expires SEPT. 6. 1997

State of North Dakota County of Cass

DL C

 $\odot$ 


U D V V

On this 1201 day of May one, 1994, before me, a notary public with and for said County, personally appeared CLIFFORD MOORE, to me known to be the person described in and who executed the same as a free act and deed.

Notary Public Oct. 1 My commission expires \_\_\_\_

My Conversion Expires OCT. 1, 1994

UDLIC.



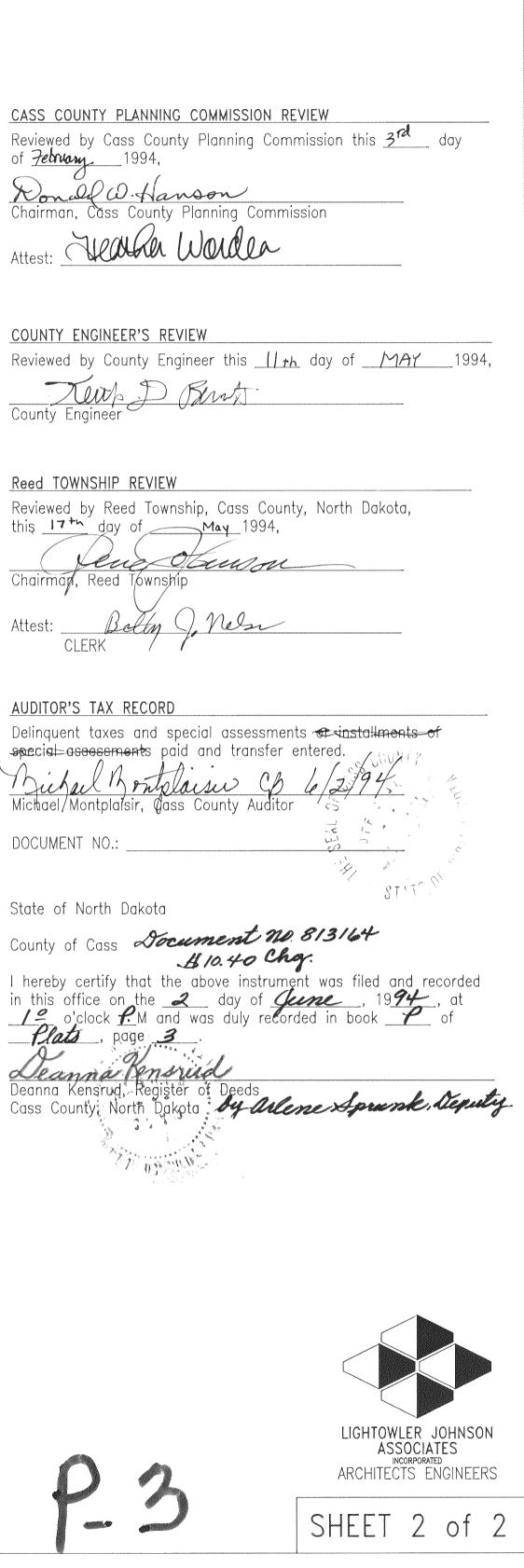
CASS	COUNTY	PLANNIN	G COMMI
Review	ed by C	Cass Cour 1994,	nty Planr
	$\mathcal{O}$	/	
Do	nald	D.Ha is County	ndon
Chairm		$\cap$	
Attest:	All	alker	Wou
1 1 2 2 3 10 10 2 5		******	

COUNTY ENGINEER'S REVIEW Kent D Bent County Engineer

Reed TOWNSHIP REVIEW
Reviewed by Reed Township, Co this <u>17+</u> day of <u>May</u>
Jens other
Chairman, Reed Township
Attest: Belly J. M.

AUDITOR'S TAX RECORD Delinquent taxes and special assessments of special-assessments paid and transfer entered. Michael Montplaisir, Cass County Auditor DOCUMENT NO .: State of North Dakota

County of Cass Socument no. 813164 3. 1





Aaron Nelson AICP, Director of Planning and Zoning Malachi Petersen, Planner Lisa Sankey, Planner Chanda Erickson, Office Manager

#### - Memorandum -

- TO: Matthew Andvik, Public Works Director Barb Erbstoesser, Parks Superintendent Tina Fisk, City Administrator Pierre Freeman, Emergency Manager Dan Fuller, Fire Chief Dan Hanson, City Engineer Mark Housh, Inspections Administrator Nick Lee, City Assessor Denis Otterness, Chief of Police Dustin Scott, Assistant City Administrator John Shockley, City Attorney SE Cass Water Resource District Utility Companies West Fargo Post Office Reed Township Jason Benson, Cass County Engineer
- FROM: Lisa Sankey, Planner
- RE: Conditional Use Permit for Private Non-Commercial Recreational Building
- DATE: December 22, 2022

The City of West Fargo has receive a request for the following:

Saucke Subdivision, a replat of Lots 10-15, Block 1 of Quam's Subdivision and all of vacated Short Street, Cass County, North Dakota and Conditional Use Permit for a private noncommercial recreational building on proposed Lot 2, Block 1 of Saucke Subdivision, Cass County, North Dakota

Please review the attached information and respond with any comments to the Planning Office by January 4, 2023, 2022. This item will be reviewed at the January 10, 2023 Planning and Zoning Commission meeting.

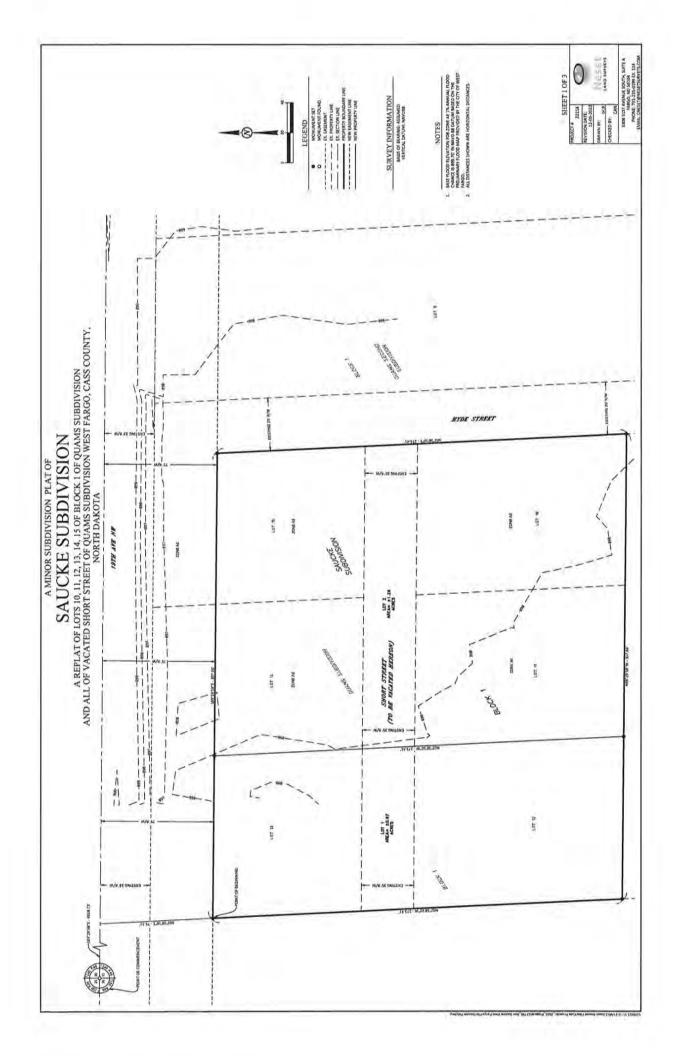
/las

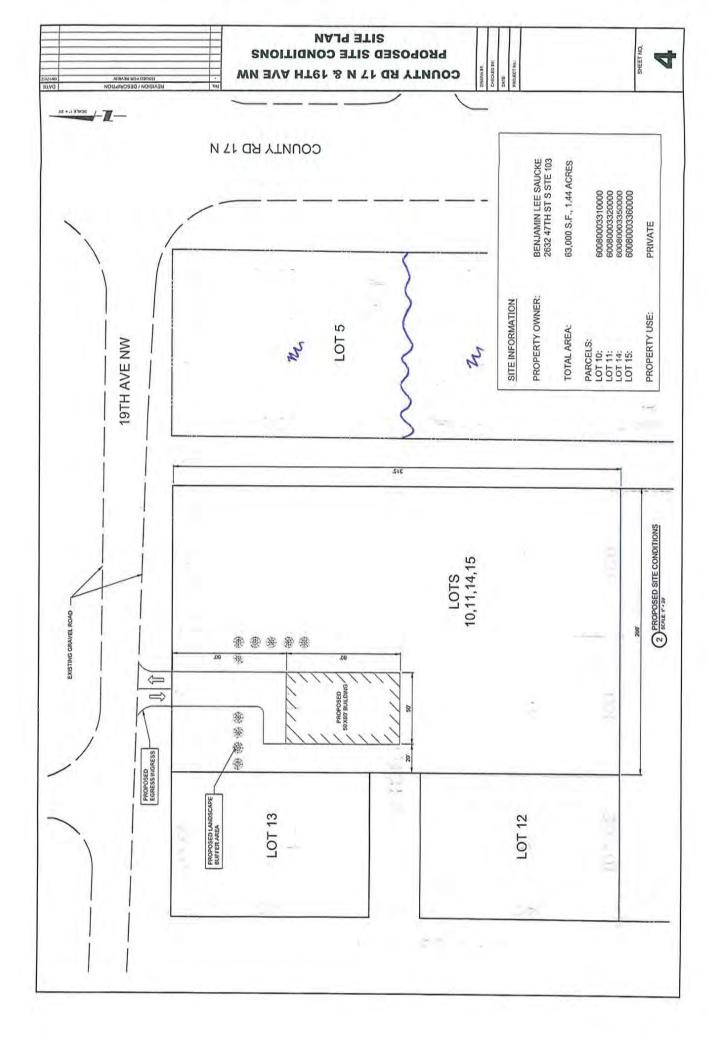


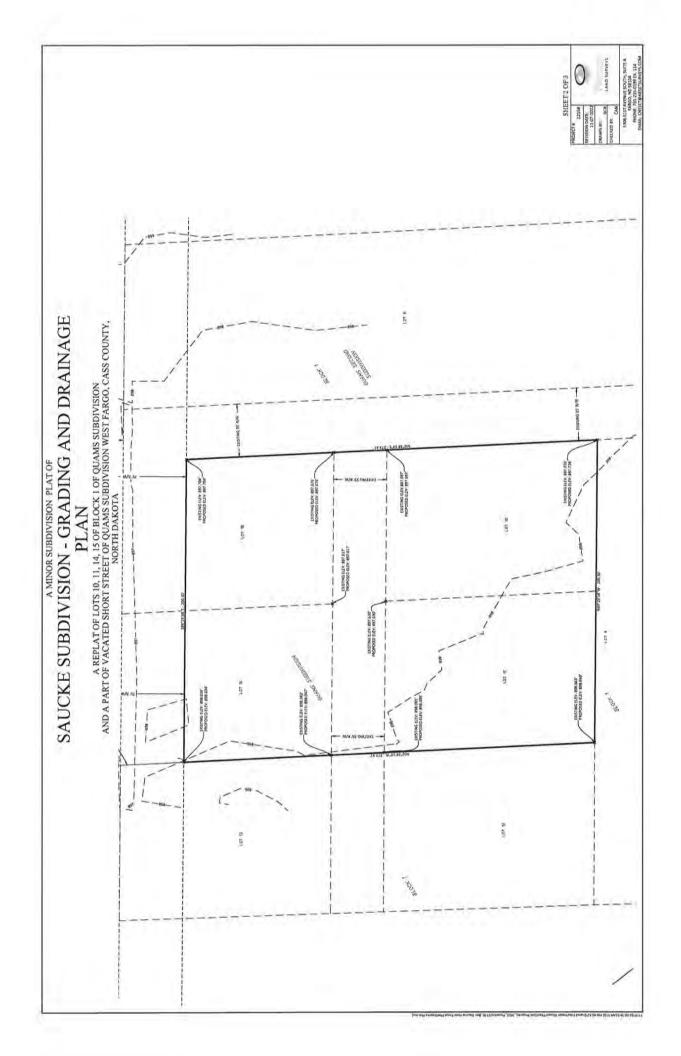












The lot is located in the City of West Fargo's Extraterritorial jurisdiction adjoining 2 major thoroughfares (19th Ave North and County Road 17). It does not seem to lend itself well to the proposed R-1E zoning district.

The majority of land around the subject site was acquired by Cass County using FEMA funds so there are heavy use restrictions. The restrictions coupled with the in place and desired r/w for road improvement projects should alleviate any concerns regarding future urbanization of this corner due to the relatively small amount of privately owned land that can effectively be developed. The plan put forward meets most if not all examples spelled out specifically in the General Purpose section of the ET provision.

Examples of the neighboring properties are attached along with a map showing the proximity of these sites to the subject property. The planned building will fit harmoniously with the examples cited.

The attached exhibits show the proposed site layout along with letters from Reed Township confirming access from 19<sup>th</sup> Avenue and Cass County Public Health regarding approval of an onsite septic. The site plan includes the granting of adequate R/W for the future expansion of 19<sup>th</sup> Avenue at no cost to the City. The building is planned for private recreational uses and not for income producing business purposes.

Respectfully Submitted,

Ben Sundy



