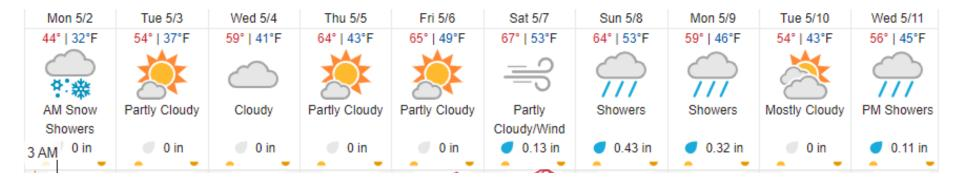
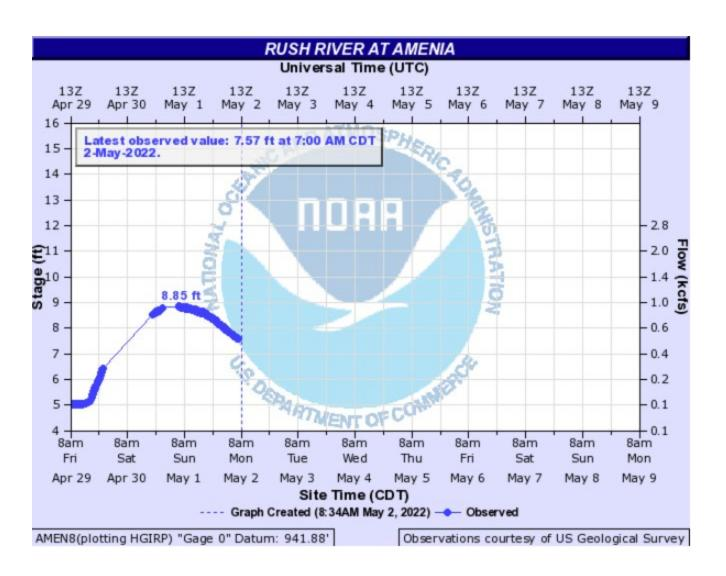
2022 Cass County Flood Update May 2nd

10 Day Weather Forecast

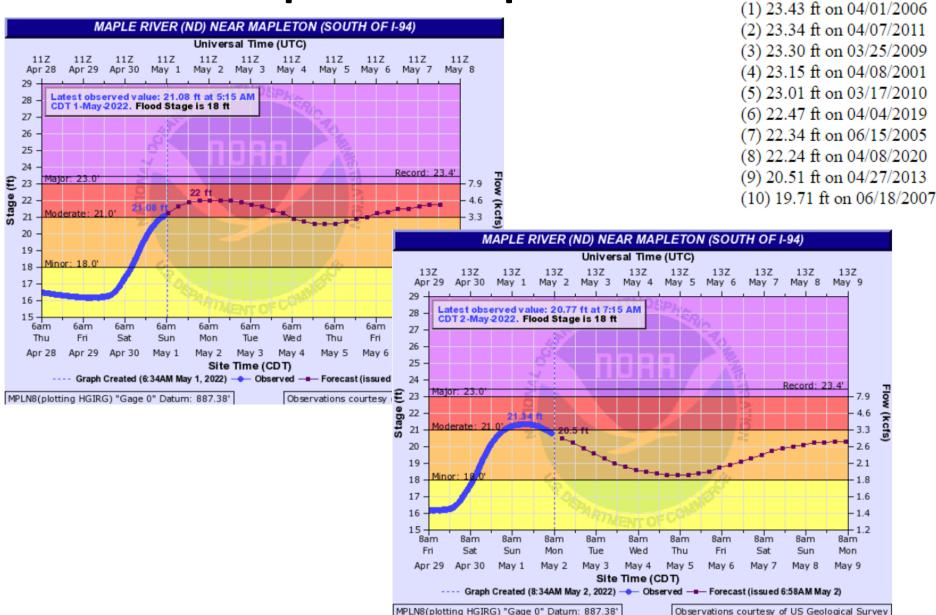


Rush River at Amenia

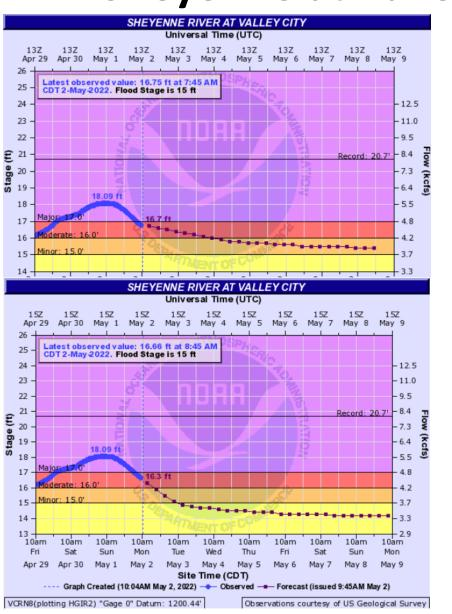


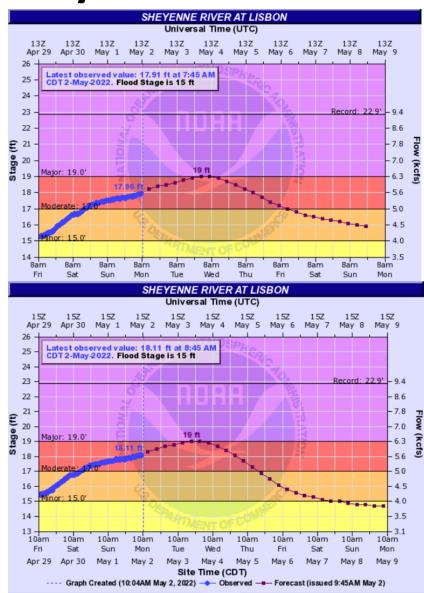
Mapleton – Top 10 Flood

Historic Crests



Sheyenne at Valley City and Lisbon





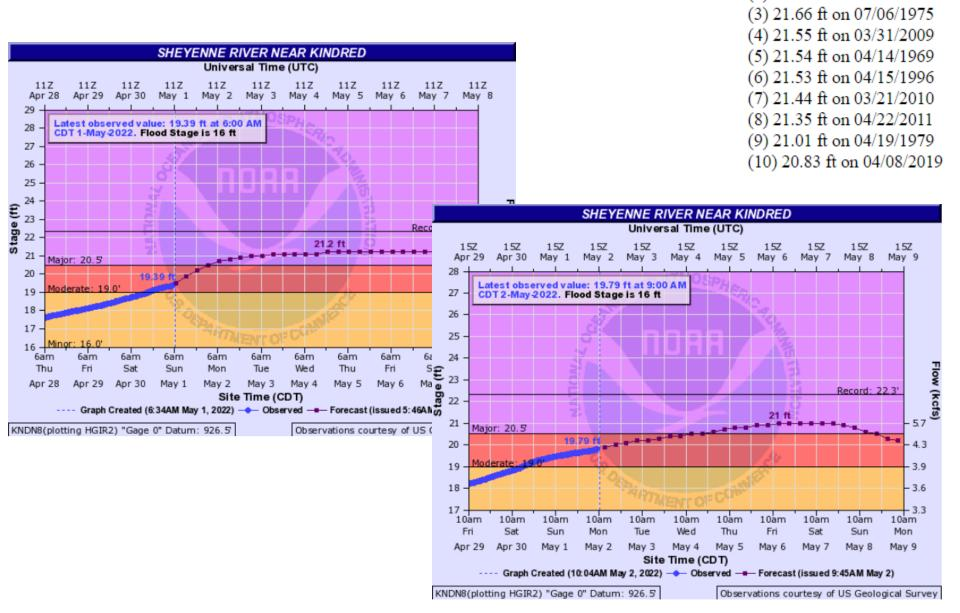
Observations courtesy of US Geological Survey

LBNN8(plotting HGIRP) "Gage 0" Datum: 1067.47"

Kindred – Top 10 Flood

Historic Crests

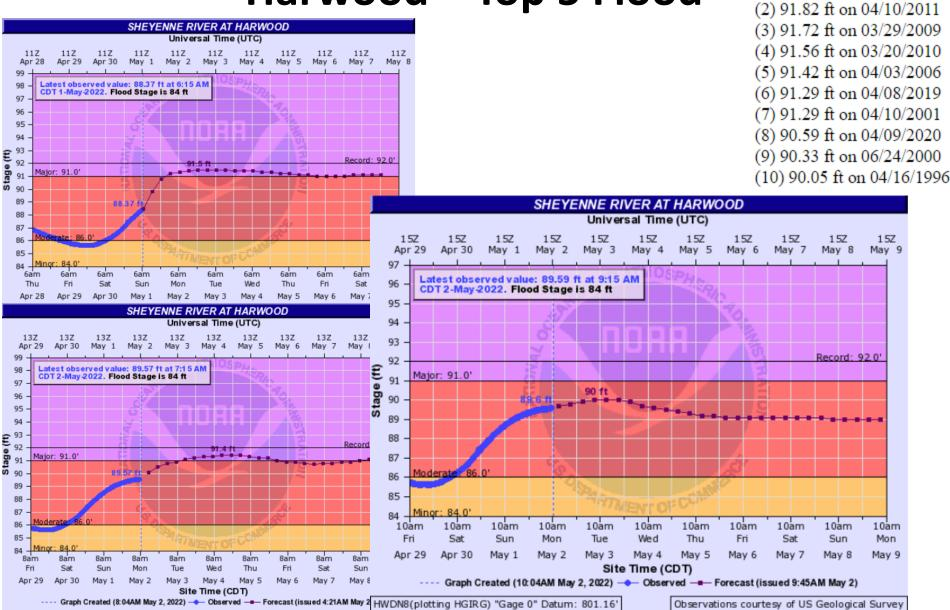
(1) 22.33 ft on 04/08/1997 (2) 22.10 ft on 01/01/1947



Harwood – Top 5 Flood

Historic Crests

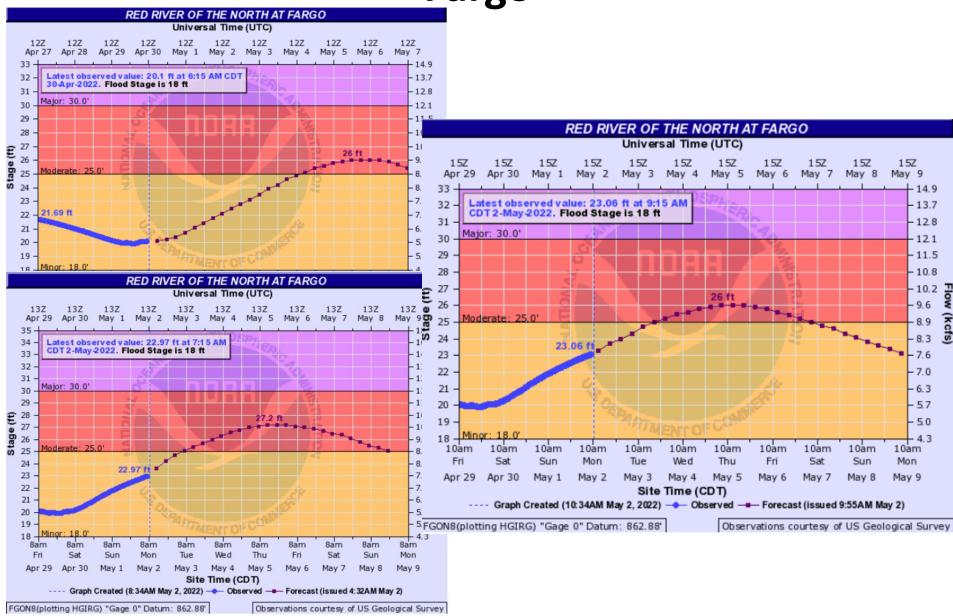
(1) 92.02 ft on 04/16/1997



Observations courtesy of US Geological Survey

HWDN8(plotting HGIRG) "Gage 0" Datum: 801.16'

Fargo

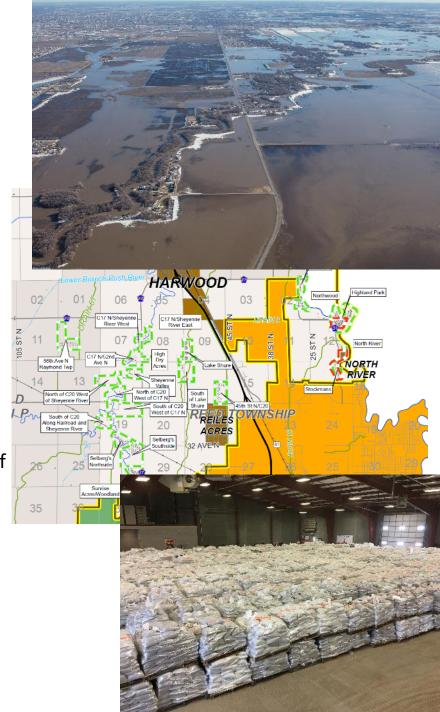


WRD Update and Dams



Cass County Sandbag Deployment

- Sandbags Filled: 10k & 5k from Fargo
- Sandbags Deployed approximately 11k
 filled bags have been delivered to the area
 between West Fargo and Harwood
- Filled Sandbags still available 4500
- Empty Sandbags:
 - 425,000 available
 - Sold in bundles of 1,000 for \$100 at the Cass County
 Highway Department
 - Cass County deliver a load of sand for every bundle of sandbags
 - Availability of Sand we will deliver from our yard
 - Fill your own at the Highway Dept.



Road Closures

Current Closures:

- Cass 10 between Buffalo and Tower City at the Maple River
- Cass 1 north of Tower City near Cass 4

Expected

- Cass 17 north of West Fargo to Harwood at Cass 20
- Cass 20 at Cass 17, at the Sheyenne River, and near Cass 13
- Potential for Cass 16 and Cass 36 between Kindred and Horace (looking less likely)



Public Information and Media

- Got information out to the media to inform the public along the Sheyenne and Maple Rivers
 - Forum, WDAY, and KVRR
- Contacted the following:
 - Harwood, Reed, Raymond, Mapleton, Warren, and Normanna Townships
 - Cities of Kindred, Harwood, and Mapleton
 - National Cemetery
 - Rural Subdivisions between WF & Harwood were covered by Deputies
 - Harwood City Flood Emergency Declaration
- Updated our Website with flood Info

