METRO FLOOD DIVERSION AUTHORITY AGENDA Thursday, July 25, 2019 3:30 PM Fargo City Commission Chambers Fargo City Hall 225 4th Street North

- 2. Introductions and Welcome 3. Approve minutes from previous meeting Item 3. Action 4. Approve order of agenda Action 5. PMC report Information 6. Army Corps of Engineers project update Information 7. Administrative/Legal Information/action a. Resolution related to execution of agreements Item 7a. 8. Public Outreach Information a. Committee report b. Updated talking points c. Business Leaders Task Force update Information/action 9. Land Management a. Committee report Item 9b. b. Property Status report 10. Finance Information/action a. Financial report Item 10a. b. Voucher approval Item 10b. c. Recommended contracting actions 11. Other Business a. Discussion and potential action related to Executive Director Information/action candidate interviews conducted on July 17th 12. Next Meeting - August 22, 2019
- 13. Adjournment

1. Call to order

cc: Local Media

METRO FLOOD DIVERSION AUTHORITY JUNE 27, 2019–3:30 PM

1. MEETING TO ORDER

A meeting of the Metro Flood Diversion Authority was held Thursday, June 27, 2019, at 3:30 PM in the Fargo City Commission Chambers with the following members present: Cass County Commissioner Mary Scherling; Cass County Commissioner Chad Peterson; Fargo City Mayor Tim Mahoney; Fargo City Commissioner Tony Grindberg; Fargo City Commissioner Dave Piepkorn; Clay County Commissioner Kevin Campbell; Clay County Commissioner Grant Weyland via conference call; Cass County Joint Water Resource District Manager Dan Jacobson; and West Fargo City Commissioner Mike Thorstad. Moorhead City Mayor Johnathan Judd; Moorhead City Council Member Chuck Hendrickson; Moorhead City Council Member Joel Paulsen; and Cass County Commissioner Rick Steen were absent. Tom Dawson, Chair of the Chamber Business Leaders Task Force, was also present.

2. INTRODUCTION AND WELCOME

Mrs. Scherling said officials from the Army Corps of Engineers were planning to attend the meeting; however, their flight was delayed, and they will not be present at the meeting.

3. MINUTES APPROVED

MOTION, passed

Mr. Grindberg moved and Mr. Piepkorn seconded to approve the minutes from the May 23, 2019, meeting as presented. Motion carried.

4. AGENDA ORDER

MOTION, passed Mr. Campbell moved and Mr. Peterson seconded to approve the order of the agenda. Motion carried.

5. MANAGEMENT UPDATE

Kim Daily from Jacobs said the actual project cost-to-date is \$465,998,454, and \$22,314,777 has been paid-to-date from the FY2019 cash budget. She reviewed contract actions approved by the Co-Executive Directors and by the Cass County Joint Water Resource District. She provided an update on activities and accomplishments over the last month, which include County Road 17 paving; substantial completion of the property structure mitigation project; approval of 40 appraisals primarily for the channel and for early/opportunistic acquisitions; and support for the NDSU Ag Impacts study.

Short-term priorities include finalization of Task Order 6 for P3 procurement and implementation; securing right-of-entry for portions of the southern embankment; and appraisal completion of all channel properties. Long-term priorities over the next six months include reactivation of the P3 procurement pending approval of Task Order 6; update to program reporting of budget and schedule; completion and implementation of financial strategy; issuance of a draft P3 Request for Proposals for the channel project; and solidify upstream structure mitigation requirements in coordination with permitting agencies.

6. ADMINITRATIVE/LEGAL UPDATE

Wells Fargo Bank loan agreement

Attorney John Shockley said Fargo and Cass County each have \$100 million loans with Wells Fargo Bank that will come due on July 31, 2019. New term sheets were prepared by Wells Fargo Bank to renew the loans and extend the maturity date to July 31, 2021. The First Amendment to Loan Agreement has been prepared for Cass County and the City Fargo of Fargo to approve.

For consideration today, is a resolution to approve the execution of the agreements between Cass County and Fargo and to consent to the amended loan agreements with Wells Fargo Bank.

MOTION, passed

Mr. Grindberg moved and Mr. Peterson seconded to adopt the Resolution Approving the Execution and Delivery of the Intergovernmental Agreement (Series 2019) between Cass County, North Dakota and the City of Fargo, North Dakota; Consenting to First Amendment to Loan Agreement between Wells Fargo Bank, N.A., and Cass County, North Dakota; and Consenting to First Amendment to Loan Agreement between Wells Fargo Bank, N.A. and the City of Fargo, North Dakota. On roll call vote, the motion carried unanimously.

WIFIA Letter of Interest

Mr. Shockley discussed financial assistance through the Water Infrastructure Finance and Innovation Act (WIFIA) program established by Congress, which is divided into two components: WIFIA EPA and WIFIA Army Corps of Engineers. For consideration today is a letter of interest for the WIFIA EPA program. In 2019 Congress appropriated \$60 million to issue up to \$6 billion in loans from 2019 to 2020. The Diversion Authority is applying for a portion of the project that is considered eligible for storm water, which includes the diversion channel and related infrastructure. The total amount of eligible components is around \$1.1 billion. WIFIA allows an entity to secure a loan for about 49% of the eligible costs, and the Diversion Authority would be looking for a loan of \$560 million. The advantage of this financing is it at Treasury rates and would not need to be paid until five years after substantial completion of the project with a 35-year re-payment plan. A letter has been drafted that shows the Diversion Authority's interest in applying for a loan and is the first step in the process. The Diversion Authority should hear back from the EPA within 90 to 120 days if it determines the Diversion Authority is invited to apply for a loan.

Mr. Shockley said other loan opportunities are available and will be forthcoming for consideration by the board.

MOTION, passed

Mr. Grindberg moved and Mr. Peterson seconded to approve the submittal of the WIFIA Letter of Interest to the Environmental Protection Agency. On roll call vote, the motion carried unanimously.

7. PUBLIC OUTREACH UPDATE

Committee report

The Public Outreach Committee met on June 26th. Rocky Schneider from AE2S distributed and reviewed project talking points that were drafted to provide to the public. Chair Scherling has asked for the talking points to be updated each month for board members to have available when asked questions about the project. Mr. Schneider showed the most recent public outreach video with Cass County Commissioner Vern Bennett. All of the videos are on the Diversion You Tube channel and receive a lot of interest by the public.

Business Leaders Task Force

Mr. Dawson anticipates the task force will meet within the next month. Mrs. Scherling thanked them for their support of the project.

8. LAND MANAGEMENT

Committee report

The Land Management Committee met on June 26th. Mrs. Scherling said one of the main issues discussed was land acquisitions needed for the project.

Moorhead-Clay County JPA

Mr. Shockley said a Minnesota Land Acquisition Joint Powers Agreement (JPA) has been drafted between the City of Moorhead and Clay County for the formation of a Minnesota lands acquisition entity. Moorhead and Clay County have both approved the JPA, which will consist of the two Clay County Commissioners from the Diversion Board, the three Moorhead City Council Members from the Diversion Board, and one member from the Buffalo-Red River Watershed District.

Mr. Campbell said the JPA is needed and will serve as a good mechanism to work with the Minnesota legislature.

MOTION, passed

Mr. Campbell moved and Mr. Jacobson seconded to approve the Minnesota Land Acquisition Joint Powers Agreement as presented. On roll call vote, the motion carried unanimously.

Property Acquisition Status Report

The Property Acquisition Status Report is updated monthly and shows the status of all parcels required for the project. The information is helpful to understand all the land purchases taking place and to monitor their progress.

9. FINANCE UPDATE

Committee report

The Finance Committee met on June 26th. Mr. Grindberg briefly reviewed the financial report and said expenditures-to-date are \$476 million, and the net cash position is \$96 million.

MOTION, passed

Mr. Grindberg moved and Mr. Peterson seconded to accept the financial report as presented. On roll call vote, the motion carried unanimously.

Voucher approval

The bills for the month are Cass County Joint Water Resource District (CCJWRD) for costs associated with the Metro Flood Diversion, OHB levee, and in-town levees; Dorsey & Whitney for legal services; Ohnstad Twichell, P.C. for legal services; and Erik R. Johnson & Associates, Ltd. for legal services.

MOTION, passed

Mr. Grindberg moved and Mr. Peterson seconded to approve the vouchers received through June 21, 2019, in the amount of \$1,865,154.33. On roll call vote, the motion carried unanimously.

Recommended Contracting Actions

Michael Redlinger, Assistant Fargo City Administrator and Co-Executive Director, discussed Task Order No. 5, which was unanimously approved by the Finance Committee and is consistent with the Master Services Agreement with CH2M Hill Engineers, Inc., a subsidiary of Jacobs Engineering, Inc. The task order defines the terms and conditions for program management consultant services effective June 29, 2019, through December 31, 2021. The subtasks are defined and include program level services, permitting and permit compliance support, and federal and state legislative support. He said since an Executive Director will be hired later this year, the task order allows this person to make an assessment of the organizational structure and possibly modify some of the current services. The total budget for the task order is \$19.9 million.

MOTION, passed

Mr. Grindberg moved and Mr. Peterson seconded to approve Task Order No. 5 for Program Management Services as presented. On roll call vote, the motion carried unanimously.

10. EXECUTIVE DIRECTOR SEARCH

Robert Wilson, Cass County Administrator and Co-Executive Director, said Skype interviews were held this week with applicants for the Executive Director position. A list of finalists is in the process of being developed to be made public. Interviews and tours will be scheduled hopefully in July for board members to participate.

11. EXECUTIVE SESSION

North Dakota state law allows the Board to meet in private session to consult with legal counsel to discuss ongoing litigation.

MOTION, passed

Mr. Piepkorn moved and Mr. Mahoney seconded that the Metro Flood Diversion Authority meet in executive session, as authorized by North Dakota Century Code § 44-04-19.1, subsections 2 and 9, to consult with its attorneys regarding the ongoing litigation in the matter of Richland/Wilkin JPA and MNDNR v. the United States Army Corps of Engineers and Fargo Moorhead Flood Diversion Authority as Intervenor, Civil File No. 0:13-cv-02262-JRT-LIB. Motion carried.

Diversion Authority Board members and key administrative staff moved to the River Room at 4:13 PM.

The executive session ended, and the meeting was re-opened to the public at 5:02 PM.

Mr. Shockley said the board met in executive session to discuss the federal litigation, and arising out of that litigation, is the matter of the decision by the Buffalo-Red River Watershed District (BRRWD) made on June 24, 2019. During that meeting the BRRWD originally voted 3-3 regarding the permit approval, and told the Diversion Authority that they were no longer going to address the permit at the meeting. All Diversion representatives and the press left the meeting. It is unclear what the tie vote would mean regarding the permit, and without notice to the Diversion Authority, press or public, the BRRWD attempted to take the matter up and denied the permit. During today's executive session there was a recommendation made that the Diversion Authority Board should take legal action regarding the permit denial.

MOTION, passed

Mr. Campbell moved and Mr. Piepkorn seconded to authorize litigation counsel, Dorsey and Whitney, to take all necessary action to appeal the June 24, 2019, decision of the Buffalo-Red River Watershed District relating to the Diversion Authority's permit application and to explore other legal actions relating to the denial of the Diversion Authority's permit application. On roll call vote, the motion carried unanimously.

12. NEXT MEETING DATE

The next meeting is scheduled for Thursday, July 11th. The meeting will be cancelled if there are no contracting actions, and the board would then meet on Thursday, July 25th.

13. ADJOURNMENT

MOTION, passed

On motion by Mr. Campbell, seconded by Mr. Peterson, and all voting in favor, the meeting was adjourned at 5:06 PM.

Minutes prepared by Heather Worden, Cass County Administrative Assistant

Member ______ introduced the following resolution and moved its adoption:

RESOLUTION AUTHORIZING CURRENT CHAIR TO EXECUTE DOCUMENTS APPROVED BY BOARD DURING PRIOR CHAIR'S TERM

WHEREAS, Moorhead Mayor, Del Rae Williams, served as Chair of the Metro Flood Diversion Authority Board (the "Board") from January 1, 2018, through December 31, 2018; and

WHEREAS, Cass County Commissioner, Mary Scherling, served as Vice Chair of the Board from January 1, 2018, through December 31, 2018; and

WHEREAS, Commissioner Scherling is currently the Chair of the Board; and

WHEREAS, a Generator Memorandum of Understanding with the City of Fargo and a Cost Reimbursement Agreement with Metro COG were approved by the Board on December 20, 2018, and are now ready to be executed; and

WHEREAS, the Metro Flood Diversion Authority desires to authorize the current Chair of the Board to execute the Generator Memorandum of Understanding and the Cost Reimbursement Agreement on behalf of the Metro Flood Diversion Authority.

NOW, THEREFORE, the Metro Flood Diversion Authority Board hereby authorizes the current Chair of the Metro Flood Diversion Authority Board to execute the Generator Memorandum of Understanding and the Cost Reimbursement Agreement on behalf of the Metro Flood Diversion Authority.

Dated: July 25, 2019.

APPROVED:

Mary Scherling, Chair

ATTEST:

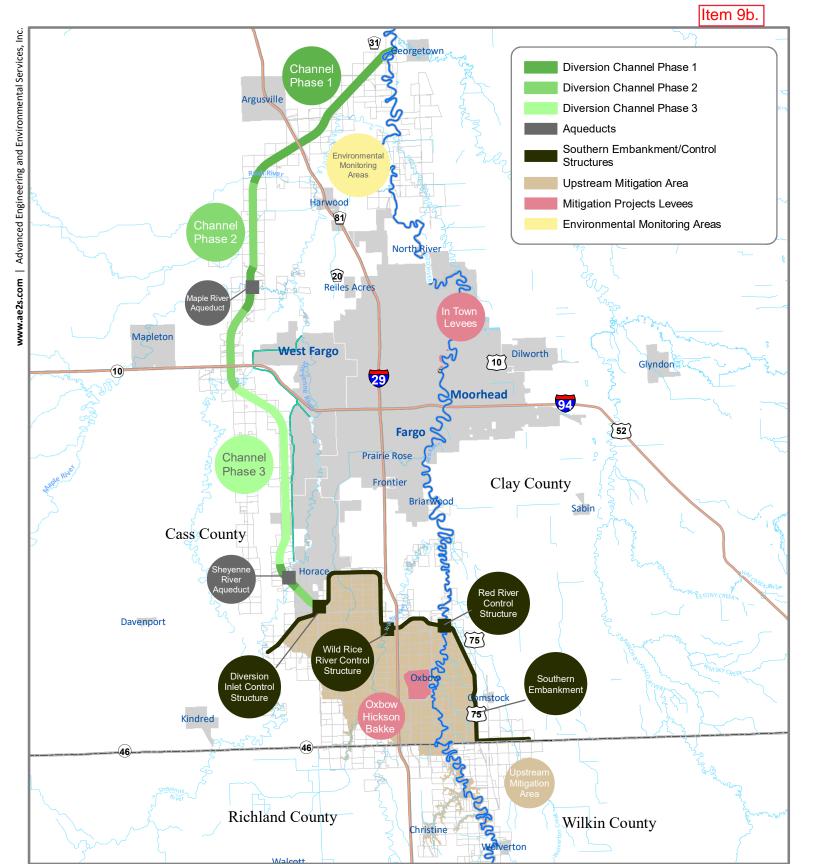
Heather Worden, Secretary

The motion for the adoption of the foregoing Resolution was duly seconded by Member


_____. On roll call vote, the following Members voted aye:

_____. The following Members

voted nay: ______. The following were absent and not voting: ______. The majority having voted aye, the motion carried and the Resolution was duly adopted.



Any reliance upon this map is at user's own risk. AE2S does not warrant the map or its features temporally accurate or fit for Al parcel acreages and legal descriptions shown hereon are based on County GIS data. Final acreages and legal descriptions to be determined by boundary survey. Coordinate System: NAD 1983 UTM Zone 14N | Edited by: cwickenheiser C:\Data\Projects\GIS Projects\FM Area Diversion\Projects\Land Acquisition\Project Work Package\!Project Wide\Overall LA Maps\PropertyAcquisitionSevenPhaseMap8x11.mxd

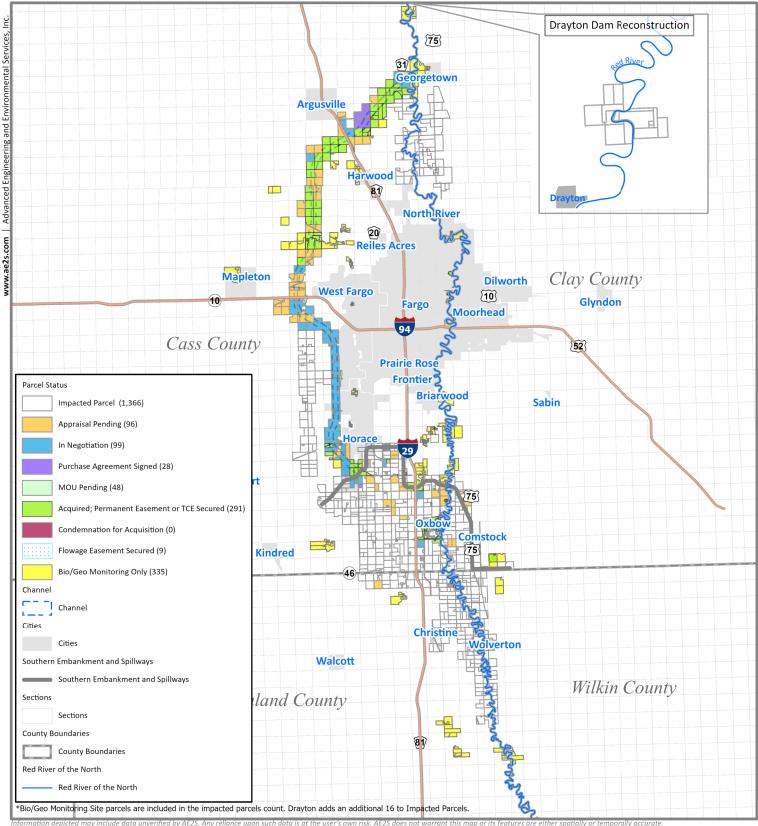


FM AREA DIVERSION KEY ACQUISITION AREAS


Map Date: 7/17/2019

Page 1 of 9





Edited by: cwickenheiser | C:\Data\Projects\GIS Projects\FM Area Diversion\FMDiversionParcelStatus.aprx



PROPERTY ACQUISITION STATUS REPORT

Date: 7/17/2019



Page 2 of 9

Cultural Mitigation Areas



Sheyenne River Site #1

(32-CS-201) Target Completion: Complete

3 parcels total (Part of Channel Phase 1) Phase 3 Cultural Mitigation (Excavation) In Work

Sheyenne River Site #2



(32-CS-5126) Target Completion: TBD

1 parcel total (Part of Channel Phase 1) Phase 2 Cultural Investigation ON HOLD pending results of Phase 3 work at Sheyenne RIver Site #1



North of Maple River Site

(32-CS-5139) Target Completion: TBD



3 parcels total

(Part of Channel Phase 1) Phase 2 Cultural Investigation complete - ND SHPO Reviewing Report, results of South of Maple River Site may impact next step at this site.

South of Maple River Site

(32-CS-5127) Target Completion: Complete



3 parcels total

(Part of Channel Phase 1) Phase 3 Cultural Mitigation (Excavation) In Work

Drain 14 Site

(32-CS-5135) Target Completion: Fall 2019

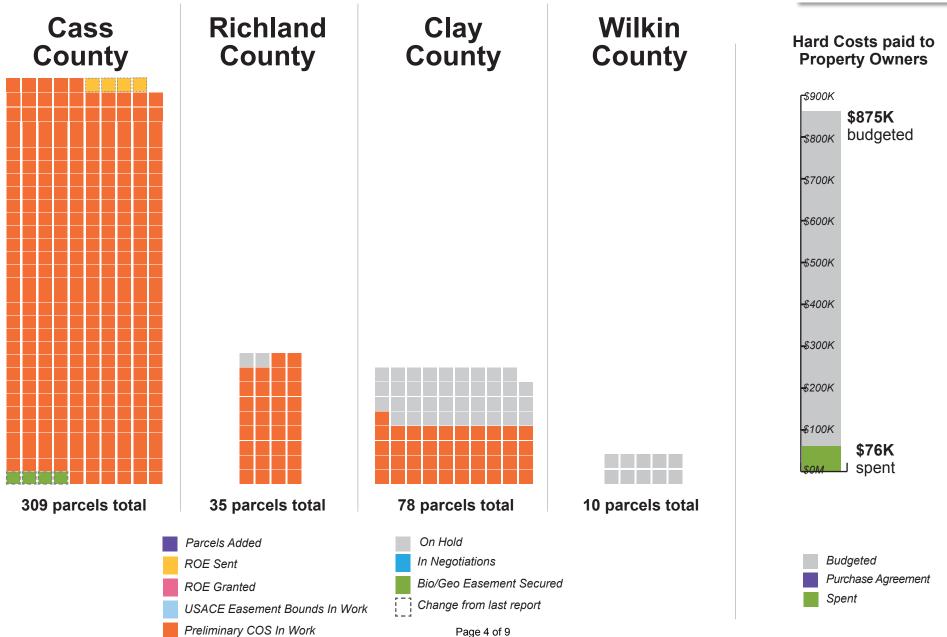


1 parcel total

(Part of Channel Phase 2) Phase 2 Cultural Investigation (Shovel Test) planned for Fall 2019, after harvest Page 3 of 9 of OIN 936.

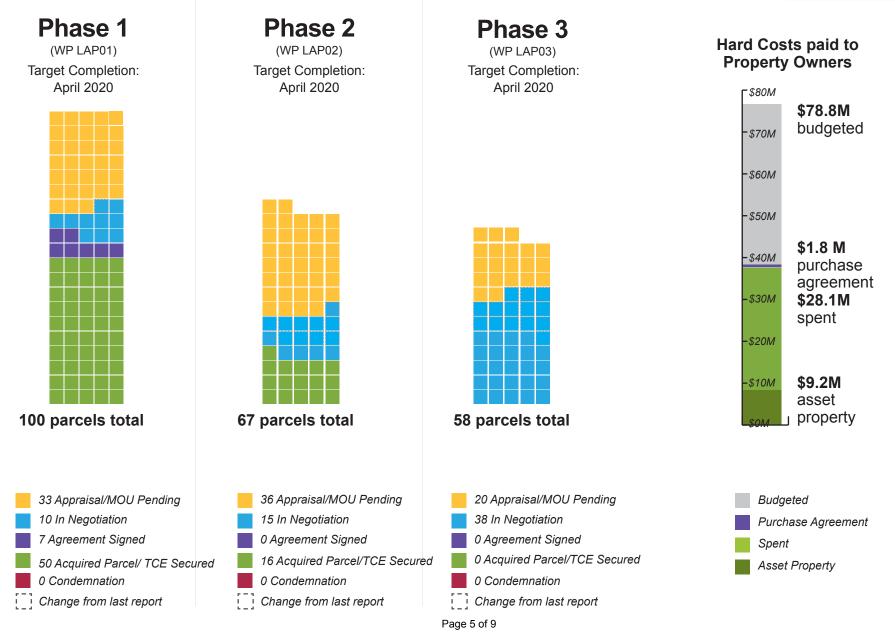
Environmental Monitoring Areas (BIOGEO)





Diversion Channel





Southern Embankment Control Structures



Diversion Inlet Control **Structure**

(WP 26) Targeted Completion: Complete



Red River Control **Structure** (WP 35) Target Completion: TBD

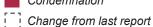












4 parcels total

0 In Negotiation

2 Appraisal Pending

0 Agreement Signed

Changed from last report

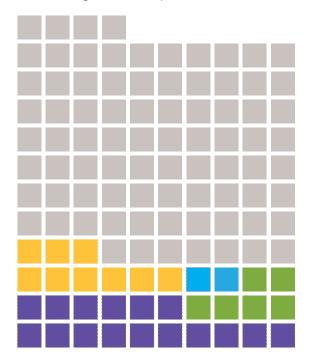
2 Acquired Parcel/ TCE Secured

Southern Embankment



Southern Embankment

(WP Reach SE-1 to SE-5 and I29) Targeted Completion: TBD



114 parcels total

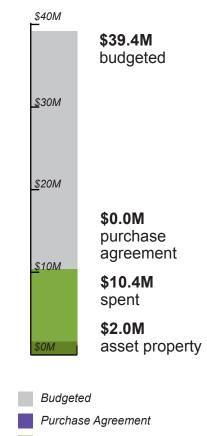
9 Appraisal/ MOU Pending
2 In Negotiation
16 Agreement Signed

- 6 Acquired Parcel
- 0 Condemnation

Change from last report

Southern Embankment & Control Structures

Hard Costs paid to Property Owners

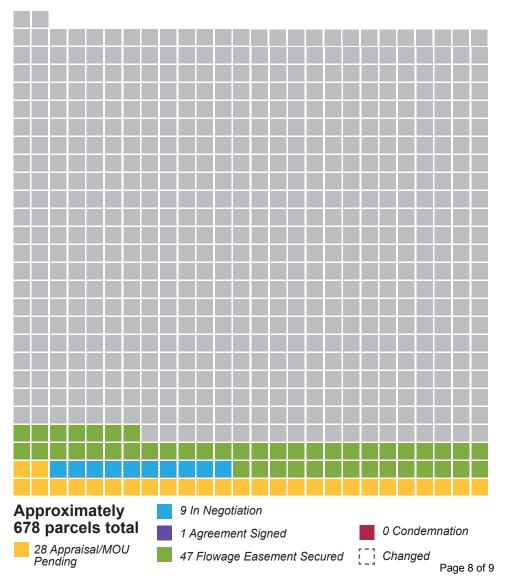


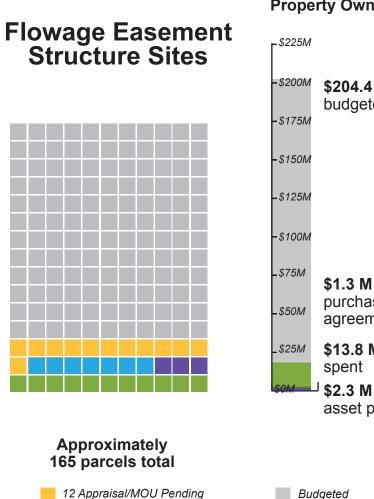


Upstream Mitigation Area (UMA)



Flowage Easements without structures





7 In Negotiation

Condemnation

Changed

3 Agreement Signed

11 Flowage Easement Secured



Hard Costs paid to **Property Owners**

\$204.4 M budgeted

\$1.3 M purchase

agreement

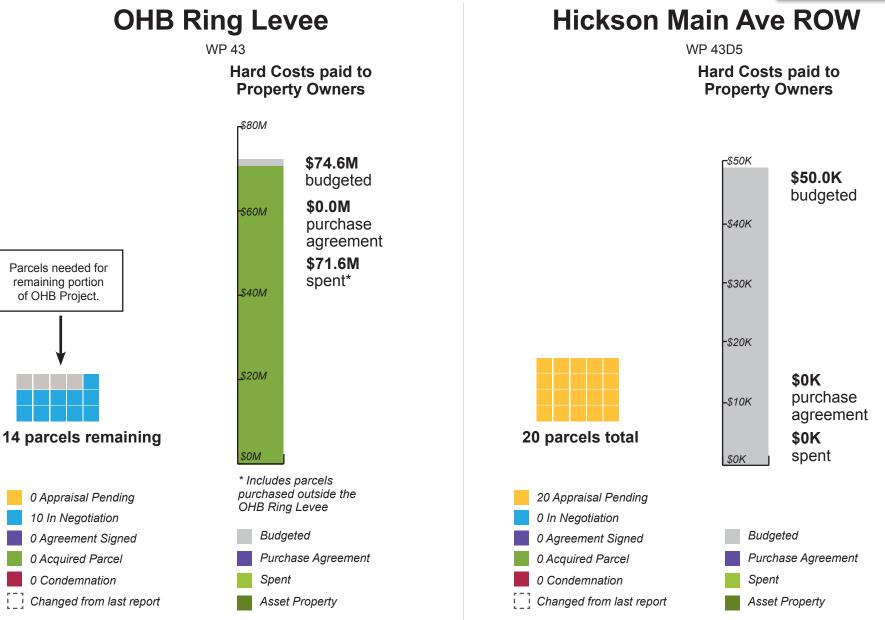
asset property

\$13.8 M

spent

OHB Projects





FM Metropolitan Area Flood Risk Management Project Fiscal Accountability Report Design Phase (Fund 790) As of 06/30/2019

	2011	2012	2013	2014	2015	2016	2017	2018	2019	Cumulative Totals
Revenues										
City of Fargo	443,138	7,652,681	7,072,961	19,373,131	28,310,373	35,212,877	31,790,784	30,068,553	15,036,346	174,960,845
Cass County	443,138	7,652,681	7,072,961	19,373,131	28,310,373	111,715,540	14,193,826	14,066,719	7,082,396	209,910,765
State Water Commission			3,782,215	602,918	31,056,740	101,436,302	23,650,143	10,229,504	16,653,324	187,411,146
Other Agencies	98,475	1,700,595	1,571,769	4,305,140	6,291,194	(13,260,368)	-		-	706,805
Reimbursements						33,880	49,699	31,034	-	114,613
Lease/Rental Payments			17,358	154,180	180,341	260,806	350,720	466,494	680,105	2,110,003
Asset Sales				616,774	315,892	175,190	117,079	-	-	1,224,935
Interest Income							505,157	1,246,875	879,542	2,631,574
Miscellaneous			226	626	427		-	356	-	1,635
Total Revenues	984,751	17,005,957	19,517,490	44,425,900	94,465,340	235,574,227	70,657,409	56,109,535	40,331,713	579,072,321
Expenditures										
7905 Army Corp Payments	-	-	875,000	1,050,000	2,725,000	47,279,000	1,230,000	-		53,159,000
7910 WIK - Administration	107,301	331,321	77,614	169,019	282,227	545,555	500,885	958,066	450,404	3,422,392
7915 WIK - Project Design	149,632	5,366,147	3,220,859	9,118,723	4,660,226	2,719,505	2,631,656	2,426,701	882,269	31,175,718
7920 WIK - Project Management	679,037	7,223,650	4,695,477	3,579,339	4,500,955	8,464,392	14,714,801	7,061,890	3,387,557	54,307,098
7925 WIK - Recreation		163,223					-	-	-	163,223
7930 LERRDS - North Dakota	48,664	3,843,620	2,763,404	17,013,358	55,948,209	46,717,049	40,728,316	8,758,761	10,917,664	186,739,045
7931 LERRDS - Minnesota		27,996	287,907	13,068	32,452	1,815,566	35,457	4,354	2,967	2,219,766
7940 WIK Mitigation - North Dakota				587,180			225,293	100,316	-	912,789
7941 WIK Mitigation - Minnesota							-	-	-	-
7950 Construction - North Dakota				1,738,638	19,269,055	42,263,916	5,976,235	805,378	5,277,054	75,330,276
7951 Construction - Minnesota							-	-	-	-
7952 Construction - O/H/B				11,282,504	5,044,001	776,720	7,365,462	7,478,270	471,595	32,418,552
7955 Construction Management				556,209	2,867,422	5,182,366	1,498,050	294,744	238,121	10,636,912
7980 Operations & Maintenance							6,403	28,538	41,493	76,435
7990 Project Financing		50,000	70,000	216,376	566,600	5,435,289	8,305,600	9,975,391	6,415,415	31,034,671
7995 Project Eligible - Off Formula Costs						-	-	-	-	-
7999 Non Federal Participating Costs	116					-	221,568	-	-	221,684
Total Expenditures	984,750	17,005,957	11,990,261	45,324,414	95,896,147	161,199,358	83,439,726	37,892,409	28,084,540	481,817,562

FM Metropolitan Area Flood Risk Management Project Statement of Net Position June 30, 2019

		Amount
Assets		
Cash	\$	89,032,147
Receivables		
State Water Commission *		9,066,785
Proceeds from Oxbow Lot Sales		499,674
Total assets		98,598,606
Liabilities		
Retainage payable		1,340,347
Rent Deposit		3,500
Total liabilities		1,343,847
NET POSITION	\$	97,254,759
	_	

FM Metropolitan Area Flood Risk Management Project FY 2019 Summary Budget Report (In Thousands) As of 30 Jun 2019

	2019 Approved Budget	Current Month	Fiscal Year To Date	% Expended	Outstanding Encumbrances	Remaining Budget Balance
Revenue Sources						
City of Fargo		2,473	15,036			
Cass County	-	1,481	7,082			
State of ND - 50 % Match	-	1,474	8,351			
State of ND - 100% Match	-	883	8,302			
State of Minnesota	-		-			
Other Agencies	-		-			
Financing Proceeds	-	50	889			
Reimbursements	-		-			
Sales of Assets	-		-			
Property Income	-	610	680			
Miscellaneous	-		-			
Total Revenue Sources	162,723	6,971	40,341	-	-	122,382
Funds Appropriated						
Diversion Channel & Assoc. Infrastructure	14,948	66	568	0%	2,876	11,505
Southern Embankment & Assoc. Infrastructure	1,136	-	33	3%	2,294	(1,191)
Other Mitigation Projects	3,960	70	722		736	2,502
In-Town Flood Protection	50,509	-	5496		6,611	38,403
Enabling Work / Other	656	0	0		-	656
Land Acquisition & Mitigation	66,519	(131)			42,562	13,390
Engineering & Design Fees	3,813	212	1176		5,223	(2,586)
Program Management	11,154	613	3096		22,782	(14,724)
Contingency			0			
Debt Service	9,996	4,940	6385		630	2,980
Maintenance	32	-	41	130%	-	(9)
Total Appropriations	162,724	5,770	28,085	17%	83,713	50,926

Data Through Date:	Sunday, June	e 30, 2019	Sumr	nary of Expe	nses		
			EX	P-2019-06			
Account_Number	ount_Number Check Date Check Number Check Date		Transaction Amount	Description	Project Number	Project_Description	
790-7910-429.33-20	6/25/2019	JB06190018 (CITY OF FARGO-AUDITORS OFFICE	\$5,203.31	CHARGE FOR COF TIME-06/19	V00102	General & Admin. WIK
		(Other Services / Accounting Services	\$5,203.31			
790-7910-429.33-25	7/4/2019	739 F	CARD BMO	\$125,512.44	Ohnstad Twichell PC	V00102	General & Admin. WIK
			Other Services / Legal Services	\$125,512.44			
790-7910-429.38-68	7/4/2019	739 F	P CARD BMO	\$3,000.00	FREDRIKSON AND BYRON P	V00102	General & Admin. WIK
			Other Services / Lobbyist	\$3,000.00			
790-7915-429.33-05	6/13/2019	296993 H	HOUSTON-MOORE GROUP LLC	\$6,873.00	LEVEE DESIGN & SUPPORT	V01613	LEVEE DESIGN & SUPPORT
	6/13/2019	296993 H	HOUSTON-MOORE GROUP LLC	\$15,897.50	DRAFT OPERATION PLANS	V01615	DRAFT OPERATIONS PLAN
	6/13/2019	296993 H	HOUSTON-MOORE GROUP LLC	\$62,348.13	PERMIT SUBMITTAL PREP	V01616	PERMIT SUBMITTAL PREP
	6/13/2019	296993 H	HOUSTON-MOORE GROUP LLC	\$39,992.62	GRADE RAISE DESIGN	V01620	SEAI-I29 GRADE RAISE DSGN
	6/13/2019	296993 H	HOUSTON-MOORE GROUP LLC	\$13,198.45	UPSTREAM MITIGATION SUPPO	V01622	MITIGATION SUPPORT SRVCS
	6/13/2019	296993 H	HOUSTON-MOORE GROUP LLC	\$3,939.00	TASK 26 WORK IN KIND	V01626	WORK-IN-KIND (WIK)
		C	Other Services / Engineering Services	\$142,248.70			
790-7920-429.33-05	6/13/2019	296993 H	HOUSTON-MOORE GROUP LLC	\$69,393.83	TASK ORDER 1 PROJECT MGMT	V01601	HMG - PROJECT MANAGEMENT
		c	Other Services / Engineering Services	\$69,393.83			
790-7920-429.33-79	6/13/2019	296961 (CH2M HILL ENGINEERS INC	\$462,061.62	INTERIM PROGRAM MGMT	V00208	CH2M HILL-4.2.18-10.12.18
		Other S	ervices / Construction Management	\$462,061.62			
790-7930-429.33-05	6/13/2019	296993 H	HOUSTON-MOORE GROUP LLC	\$4,745.70	BOUNDARY SURVEYING	V01628	BOUNDARY SURVEYING SRVCS
		c	Other Services / Engineering Services	\$4,745.70			
790-7930-429.33-25	7/4/2019	739 F	P CARD BMO	\$127,021.50	DORSEY AND WHITNEY LLP	V00101	Dorsey Whitney Legal
	7/4/2019	739 F	P CARD BMO	\$467.00	Ohnstad Twichell PC	V00103	General & Admin. LERRDS
			Other Services / Legal Services	\$127,488.50			
90-7930-429.33-79	6/13/2019	296961 (CH2M HILL ENGINEERS INC	\$237,937.91	PROPERTY ACQUISITION MGMT	V00210	CH2M HILL-LAND ACQUISITON
		Other S	ervices / Construction Management	\$237,937.91			
90-7930-429.71-31	6/17/2019	22209 (CITY OF FARGO-AUDITORS OFFICE	-\$373,437.00	224-REFUND OF COURT DEPOS	V01701	ND LAND PURCH-OUT OF TOWN
			Land / Easements	-\$373,437.00			
790-7950-429.33-05	6/13/2019	296993 H	HOUSTON-MOORE GROUP LLC	\$178.50	SEAI PROJECT SERVICES	V01624	CONSTRUCTN/BID SVCS WP28A
	6/13/2019	296993 H	HOUSTON-MOORE GROUP LLC	\$1,016.13	COMPLIANCE OBSERVATION	V01629	WORK COMPLIANCE OBSERV.
		c	Other Services / Engineering Services	\$1,194.63			

METRO FLOOD D	VERSION A	UTHORI	ГҮ				Wednesday 10 July 2019		
Data Through Date:	Sunday, June	e 30, 2019	Sumi	nses					
			EX	EXP-2019-06					
Account_Number	Check Date	Check Number	Vendor_Name	Transaction Amount	Description	Project Number	Project_Description		
790-7952-429.33-05	6/13/2019	296993	HOUSTON-MOORE GROUP LLC	\$21,987.89	SERVICES DURING CONSTRUCT	V01623	CONSTRUCTN/BID SVCS WP43		
			Other Services / Engineering Services	\$21,987.89					
790-7990-429.33-25	7/4/2019	739	P CARD BMO	\$2,657.50	Ohnstad Twichell PC	V00102	General & Admin. WIK		
			Other Services / Legal Services	\$2,657.50					
790-7990-520.80-10	7/8/2019	JB06190026	CITY OF FARGO-AUDITORS OFFICE	\$3,519,000.00	6.1.2019 CFP DEBT PAYMENT	V02824	COF - CFP BOND PAYMENTS		
			Debt Service / Bond Principal	\$3,519,000.00					
790-7990-520.80-20	7/8/2019	JB06190026	CITY OF FARGO-AUDITORS OFFICE	\$1,420,470.00	6.1.2019 CFP DEBT PAYMENT	V02824	COF - CFP BOND PAYMENTS		
			Debt Service / Interest on Bonds	\$1,420,470.00					
790-7990-520.80-32	7/8/2019	JB06190026	CITY OF FARGO-AUDITORS OFFICE	\$300.00	6.1.2019 CFP DEBT PAYMENT	V02824	COF - CFP BOND PAYMENTS		
		I	Debt Service / Paying Agent & Trustee	\$300.00					
			Total Amount Invoiced this period	\$5,769,765.03					
				\$0.00	Less Paid Retainage				
				\$5,769,765.03	Total Less Paid Retainage				

FM Metropolitan Area Flood Risk Management Project Cumulative Vendor Payments Since Inception

As of June 30, 2019

Vendors	Co	Approved ntract/Invoice Amount		Liquidated		Outstanding Encumbrance	Purpose
CASS COUNTY JOINT WATER		Anount					Land Purchases, O/H/B Ring Levee,
RESOUR	\$	222,995,271.79	\$	180,916,344.35	\$	42,078,927.44	
							Program, Project, Construction and
CH2M HILL ENGINEERS INC	\$	71,494,715.97	\$	49,542,340.19	\$	21,952,375.78	
ARMY CORP OF ENGINEERS	\$	53,159,000.00	\$	53,159,000.00	\$	-	Local Share
HOUSTON-MOORE GROUP LLC	\$	49,802,262.02	\$	42,777,406.54	\$	7,024,855.48	Engineering Services
INDUSTRIAL BUILDERS INC	\$	48,010,165.37	\$	41,533,861.68	\$	6,476,303.69	Const - 2nd St North Pump Station Project and 2nd Street Floodwall
INDUSTRIAL BUILDERS INC	Ψ	40,010,103.37	φ	41,333,001.00	φ	0,470,505.09	Relocation, Accounting Svcs, and Bank
CITY OF FARGO	\$	18,604,021.29	\$	18,604,021.29	\$	-	Loan Advance DS Payments
SERVICES I	\$	17,605,821.19	\$	17,493,762.16	\$	112,059.03	Street Floodwall
		,,.		,,	-	,	
OXBOW, CITY OF	\$	15,527,276.94	\$	15,147,483.12		379,793.82	MOU Agreement
MEYER CONTRACTING INC	\$	12,149,874.79	\$	12,129,612.10	\$	20,262.69	Construction/Demolition Services
DORSEY & WHITNEY LLP	\$	6,950,979.57	\$	6,950,979.57	\$	-	Legal Services
ASHURST LLP	\$	6,715,133.70	\$	3,895,542.81	\$	2,819,590.89	PPP (P3) Legal Counsel
CASS COUNTY TREASURER	¢	E 700 400 40	¢		¢	400 070 00	Property Taxes and Bank Loan Advance
JP MORGAN CHASE-LOCKBOX	\$	5,708,430.43	\$	5,225,551.43	\$	482,879.00	DS Payments
PROCES	\$	3,377,000.00	\$	2,746,626.73	\$	630,373.27	Financial Advisor
OHNSTAD TWICHELL PC	\$	3,159,982.42	\$	3,159,982.42	\$	-	ROE and Bonding Legal Fees
MINNESOTA DNR	\$	2,632,755.60		2,632,755.60	\$	-	EIS Scoping
CENTURYLINK	\$	2,586,742.00	\$	2,586,742.00	\$		Utility Relocation
LANDWEHR CONSTRUCTION INC	\$	2,316,627.66	•	2,305,622.16	\$	11,005.50	Const - In-Town Demolition Contracts
URS CORPORATION	\$	1,922,118.42	\$	1,805,670.90	\$	116,447.52	Engineering Services
KENNELLY & OKEEFFE	\$	1,729,110.56	\$	1,729,110.56	\$	-	Home Buyouts
	Ψ	1,723,110.00	Ψ	1,720,110.00	Ψ		
HOUGH INCORPORATED	\$	1,639,524.33	\$	1,639,524.33	\$	-	Const - 2nd Street South Flood Control
REINER CONTRACTING INC	\$	1,599,646.21	\$	1,599,646.21	\$	-	Management
CONSOLIDATED							
COMMUNICATIONS	\$	1,063,096.11	\$	1,063,096.11	\$	-	Utility Relocation
ORACLE AMERICA, INC	\$	1,015,290.00	\$	306,856.00	\$	708,434.00	Electronic Data Mgmt and Record Storage System
TERRACON CONSULTING	Ψ	1,013,290.00	φ	300,030.00	φ	700,434.00	Storage System
ENGINEERS	\$	909,149.49	\$	840,105.41	\$	69,044.08	Materials Testing
RILEY BROTHERS	•	,	•	,	Ť	,	Construction - County Roads 16 & 17
CONSTRUCTION	\$	807,871.82	\$	807,871.82	\$	-	Realignment
XCEL ENERGY	\$	753,515.88	\$	753,515.88	\$	-	Utility Relocation
MOORE ENGINEERING INC	\$	662,468.17	\$	662,468.17	\$	-	Engineering Services
US BANK	\$	626,849.03	\$	626,849.03	\$	-	Loan Advance DS Payments
DUCKS UNLIMITED	\$	587,180.00	\$	587,180.00	\$	-	Wetland Mitigation Credits
HOUSTON ENGINEERING INC	\$	576,669.57	\$	576,669.57	\$	-	Engineering Services
ERIK R JOHNSON & ASSOCIATES	\$	558,910.83	\$	557,078.03	\$	1,832.80	Legal Services
							Retention Projects - Engineering
RED RIVER BASIN COMMISSION	\$	500,000.00	\$	500,000.00	\$	-	Services
	\$	500,000.00	\$	500,000.00	\$	-	Flowage Easements Valuation
HOFFMAN & MCNAMARA NURSERY&LAN	\$	486,502.29	\$	161 111 10	\$	22,361.13	Construction - Landscape
NORTHERN TITLE CO	э \$	486,502.29	ֆ \$	464,141.16 484,016.00	ֆ \$	22,301.13	Land Purchases
AT & T	э \$	461,031.30	ֆ \$	461,031.30	э \$		Utility Relocation
SCHMIDT AND SONS	Ψ	+01,031.30	Ψ	-01,001.30	Ψ	-	
CONSTRUCTION	\$	460,858.00	\$	351,178.00	\$	109,680.00	Oxbow Housing Relocation
BRAUN INTERTEC CORP	\$	431,381.25	\$	372,643.04	\$	58,738.21	Quality Testing
FARGO MOORHEAD	<u> </u>	,			É	,	, s
METROPOLITAN	\$	368,858.35	\$	253,858.35	\$	115,000.00	Lidar Imaging
NDSU BUSINESS OFFICE	\$	344,145.00	\$	183,408.50	\$	160,736.50	Ag Risk Study Services
ACONEX (NORTH AMERICA) INC	\$	306,856.00	\$	306,856.00	\$	-	Storage System
BEAVER CREEK ARCHAEOLOGY	\$	291,990.00	\$	146,109.77	\$	145,880.23	Engineering Services

	FM Metropolitar					t
	Cumulative		dor Payments S		ce Inception	
		AS	of June 30, 20	19		
Vendors	Approved Contract/Invoice Amount		Liquidated		Outstanding Encumbrance	Purpose
702 COMMUNICATIONS	\$ 266,892.07	\$	266,892.07	\$	-	Utility Relocation
SPRINT	\$ 256,409.37	\$	256,409.37	\$	-	Utility Relocation
INC	\$ 240,000.00		183,813.50	\$	56,186.50	P3 Risk Advisory Services
BUFFALO-RED RIVER	A 004 500 00		004 500 00	*		Retention Projects - Engineering
WATERSHED DI	\$ 221,568.00	\$	221,568.00	\$	-	Services
CASS RURAL WATER USERS DIST	\$ 213,335.00	\$	213,335.00	\$	-	Utilities and Utility Relocation Oxbow MOU - Golf Course Consulting
ROBERT TRENT JONES	\$ 200,000.00	\$	200,000.00	\$	-	Agreement
FREDRIKSON & BYRON, PA	\$ 184,230.06	\$	184,230.06	\$	-	Lobbying Services
SPRINGSTED INCORPORATED	\$ 178,010.15	\$	178,010.15	\$	-	Financial Advisor
S & S LANDSCAPING CO INC	\$ 150,528.50	\$	31,123.00	\$	119,405.50	Construction - Landscape
PFM PUBLIC FINANCIAL MANAGEMEN	\$ 146,460.00	\$	146,460.00	\$	-	Financial Advisor
GRAY PANNELL & WOODWARD LLP	\$ 143,800.68	\$	143,800.68	\$	_	Legal Services
AT&T NETWORK OPERATIONS	\$ 125,238.30		125,238.30	φ \$	-	Utility Relocation
CENTURYLINK ASSET	. ,		120,200.000	Ť		
ACCOUNTING-B	\$ 118,871.82		118,871.82	\$	-	Utility Relocation
ENVENTIS UNITED STATES GEOLOGICAL	\$ 115,685.62	\$	115,685.62	\$	-	Utility Relocation
SURVE CASS COUNTY ELECTRIC-4100 32	\$ 104,600.00	\$	104,600.00	\$	-	Stage Gage Installation
A	\$ 104,195.00	\$	97,995.00	\$	6,200.00	Utility Services / Relocation
EL ZAGAL TEMPLE HOLDING CO	\$ 76,000.00		76,000.00		-	Easement Purchase for El Zagal Levee
HKA GLOBAL, INC	\$ 74,353.00	\$	74,353.00	\$	-	Professional Services
GERSON LEHRMAN GROUP, INC.	\$ 60,819.00	\$	60,819.00	\$	-	Legal Services
NIXON PEABODY LLC	\$ 60,000.00		60,000.00		-	Legal Services
ADVANCED ENGINEERING INC	\$ 50,000.00		50,000.00	\$	-	Public Outreach
	\$ 47,973.00		47,973.00	\$	-	Quality Testing
	\$ 46,920.00	_	46,920.00	\$	-	Stage Gage Installation
WARNER & CO MIDCONTINENT	\$ 40,567.00	\$	40,567.00	\$	-	General Liability Insurance
COMMUNICATIONS	\$ 37,318.95	\$	37,318.95	\$	-	Utility Relocation
CPS HR CONSULTING	\$ 36,983.09	\$	32,793.22	\$	4,189.87	HR Consulting
CLAY COUNTY AUDITOR	\$ 34,538.71		34,538.71	\$	-	Property Tax, Home Buyout Demo
AMERICAN ENTERPRISES INC	\$ 34,000.00		34,000.00		-	Test Pits
GEOKON INC	\$ 33,815.36		33,815.36	\$	-	Vibrating Wire Piezometer Equipment
COLDWELL BANKER NAASTAD BROTHERS, INC	\$ 33,066.02 \$ 30,856.40		33,066.02	\$	- 30,856.40	Property Management Services Roadway Ditch Work
WESTERN AREA POWER	\$ 30,856.40	Э	-	\$	30,856.40	Roadway Ditch work
ADMINISTRAT	\$ 30,000.00	\$	30,000.00	\$	-	P3 Support Services
ND WATER USERS ASSOCIATN	\$ 25,000.00	\$	25,000.00	\$	-	Membership Dues
XCEL ENERGY-FARGO	\$ 16,275.85	\$	16,275.85	\$	-	Utility Relocation
PRIMORIS AEVENIA INC	\$ 16,230.00		16,230.00	\$	-	Utility Relocation
MOORHEAD, CITY OF	\$ 15,062.90		15,062.90		-	ROE Legal Fees
	\$ 14,500.00		14,500.00	\$	-	Permit fee
BRIGGS & MORGAN PA	\$ 12,727.56	\$	12,727.56	\$	-	Legal Services
PROSOURCE TECHNOLOGIES, INC	\$ 8,324.94		8,324.94	_	-	Vibrating Wire Piezometer Equipment
NEWMAN SIGNS INC	\$ 5,816.00		5,816.00		-	Sinage
	\$ 3,575.00		3,575.00	\$	-	Legal Services
MCKINZIE METRO APPRAISAL STUDIO 7 PRODUCTIONS	\$ 3,200.00 \$ 3,170.00		3,200.00 3,170.00	\$ \$	-	Appraisal Services Video Productions
BUILDING & GROUNDS	φ 3,170.00	φ	3,170.00	φ	-	
MANAGEMENT	\$ 2,592.50	\$	2,592.50	\$	-	Lawn Mowing Services

	F٨	A Metropolitan	Are	a Flood Risk M	lana	agement Projec	t					
		Cumulative	Ven	dor Payments	Sine	ce Inception						
	As of June 30, 2019											
Vendors	с	Approved ontract/Invoice Amount		Liquidated		Outstanding Encumbrance	Purpose					
SEIGEL COMMUNICATIONS SERVICE	\$	2,345.00	\$	2,345.00	\$	_	Public Outreach					
BNSF RAILWAY CO	↓ \$	2,325.00	\$	2,325.00	\$		Permits for In-Town Levee Projects					
COUGAR TREE CARE INC	\$	2,300.00	\$	2,300.00	\$	-	Tree Removal					
FORUM COMMUNICATIONS	Ŷ	2,000100	Ŷ	2,000.00	Ŷ							
(LEGALS)	\$	2,224.20	\$	2,224.20	\$	-	Advertising Services					
	¢		¢		¢							
(ADVERT)	\$	1,743.77	\$	1,743.77	\$	-	Advertising Services					
NORTH DAKOTA TELEPHONE CO	\$	1,697.00	\$	1,697.00	\$	-	Communication					
ERBERT & GERBERTS SUBS	\$	1,232.29	\$	1,232.29	\$	-	lunches for the task force meetings					
HUBER, STEVE	\$	1,056.43	\$	1,056.43	\$	-	Home Buyouts					
							SEEDING, ROAD REPAIR, DUST					
WARREN TOWNSHIP	\$	1,023.72	\$	1,023.72	\$	-	CONTROL					
DEPT OF NATURAL RESOUR	\$	1,000.00	\$	1,000.00	\$	-	DNR Dam Safety Permit Application Fee					
TRIO ENVIRONMENTAL	Ψ	1,000.00	Ψ	1,000.00	Ψ	-	Asbestos and LBP Testing - Home					
CONSULTING	\$	747.60	\$	747.60	\$	-	Buyouts					
NDSU-DINING-STORE 685	\$	701.75	\$	701.75	\$	-	Meeting Incidentals					
RED RIVER TITLE SERVICES INC	\$	675.00	\$	675.00	\$	-	Abstract Updates					
HEARTLAND SEEDS, INC.	\$	600.00	\$	600.00	\$	-	Lawn Mowing Services					
BNSF RAILWAY COMPANY	\$	600.00	\$	600.00	\$	-	MOU Agreement					
CIVIL DESIGN INC	\$	595.00	\$	595.00	\$	-	MOU Agreement					
RED RIVER VALLEY COOPERATIVE A	\$	536.96	\$	536.96	\$		Electricity - Home Buyouts					
FERRELLGAS	φ \$	496.00	φ \$	496.00	\$ \$		Propane - Home Buyouts					
BROKERAGE PRINTING	Ф \$	490.00	ф \$	490.00	\$ \$		Custom Printed Forms					
DAWSON INSURANCE AGENCY	¢ \$	388.52	\$	388.52	\$	-	Property Insurance - Home Buyouts					
KOCHMANN, CARTER	\$	315.00	\$	315.00	\$	-	Lawn Mowing Services					
GALLAGHER BENEFIT SERVICES	Ŧ		+		-							
INC	\$	250.00	\$	250.00	\$	-	Job Description Review					
DONS PLUMBING	\$	240.00	\$	240.00	\$	-	Winterize - Home Buyouts					
HARWOOD TOWNSHIP, CASS, ND	\$	208.91	\$	208.91	\$	-	Township Meeting Expenses					
WALMART STORE #4352	\$	161.97	\$	161.97	\$	-	Meeting Incidentals					
CURTS LOCK & KEY SERVICE INC	\$	138.10	\$	138.10	\$	-	Service Call - Home Buyouts					
GOOGLE LOVEINTHEOVEN	\$	116.00	\$	116.00	\$	-	Meeting Incidentals					
LANE, BARRET	\$	108.77	\$	108.77	\$	-	Lodging Expense					
FEDERAL EXPRESS CORPORATION	\$	71.89	\$	71.89	\$	-	Postage					
Grand Total	\$	565,530,981.41	\$	481,817,562.08	\$	83,713,419.33						

FM Metropolitan Area Flood Risk Management Project Lands Expense - Life To Date As of June 30, 2019

Property Address	Purchase Date	Purchase Price	Earnest Deposit	Relocation Assistance	Sale Proceeds	Total
Commercial Relocations - Fargo						
Park East Apartments - 1 2nd St S	6/23/2015	9,240,246.10	-	708,126.94	-	9,948,373.04
Howard Johnson - 301 3rd Ave N	11/2/2015	3,266,079.60	-	3,752,607.61	(1,100.00)	7,017,587.21
Fargo Public School District - 419 3rd St N	3/16/2016	1,903,475.78	-	6,469,727.55	-	8,373,203.33
Mid America Steel - NP Ave, North	6/21/2016	437,371.41	-	5,370,000.00	-	5,807,371.41
Case Plaza - 117 NP Ave N	1/12/2017	250,449.12	-	-	-	250,449.12
Shakey's Pizza - DFI AP LLC - 203 4th Ave N	3/21/2017	1,002,367.69	-	-	-	1,002,367.69
Home Buyouts - Fargo						
1322 Elm St N	11/19/2014	347,270.27	-	47,168.14	-	394,438.41
1326 Elm St N	12/23/2014	230,196.41	-	8,001.02	-	238,197.43
1341 N Oak St	1/29/2015	309,888.24	-	78,889.24	-	388,777.48
1330 Elm St N	2/12/2015	229,982.44	-	62,362.63	-	292,345.07
18 North Terrace N	4/2/2015	129,698.25	-	44,688.72	-	174,386.97
1318 Elm St N 724 North River Road	5/29/2015	229,012.67	-	55,452.01	-	284,464.68
1333 Oak Street N	6/8/2015	194,457.83	-	35,615.30	-	230,073.13
26 North Terrace N	6/24/2015	238,513.23	-	5,249.00	-	243,762.23
16 North Terrace N	9/11/2015	138,619.58	-	12,620.00	-	151,239.58
24 North Terrace N	9/24/2015	227,987.50	-	96,717.14 29,269.60	-	324,704.64
1314 Elm Street N	11/25/2015 12/18/2015	182,437.38 225,800.09	-	42,025.00	-	211,706.98 267,825.09
12 North Terrace N	2/9/2016	10,191.00		42,023.00		10,191.00
1313 Elm Street N	1/23/2017	350,000.00	-	3,360.00	-	353,360.00
Home Buyouts - Moorhead						
387 170th Ave SW	11/1/2013	281,809.91	-	-	(8,440.00)	273,369.91
16678 3rd St S		214,000.00	-	84,060.80	-	298,060.80
Home Buyouts - Oxbow						
105 Oxbow Drive	11/28/2012	216,651.85	-	-	(181,249.54)	35,402.31
744 Riverbend Rd	12/3/2012	343,828.30	-	2,435.00	-	346,263.30
121 Oxbow Drive	7/31/2013	375,581.20	-	-	(186,918.33)	188,662.87
333 Schnell Drive	9/20/2013	104,087.79	-	-	-	104,087.79
346 Schnell Drive	2/13/2014	512,970.73	-	7,200.00	-	520,170.73
345 Schnell Drive	10/24/2014	478,702.98	-	6,869.44	-	485,572.42
336 Schnell Drive	1/29/2015	310,888.51	-	185,620.00	-	496,508.51
5059 Makenzie Circle	5/21/2015	2,698,226.97	-	10,549.70	-	2,708,776.67
357 Schnell Dr / 760 River Bend Rd	6/18/2015	466,720.80	-	176,524.79	-	643,245.59
349 Schnell Dr / 761 River Bend Rd	6/26/2015	306,725.20	-	309,992.53	-	616,717.73
748 Riverbend Rd / 755 River Bend Rd	9/1/2015	480,783.92	-	205,699.82	-	686,483.74
361 Schnell Dr / 764 River Bend Rd	9/2/2015	490,091.32	-	267,757.65	-	757,848.97
752 Riverbend Rd / 768 River Bend Rd	9/4/2015	469,078.13	-	507,103.56	-	976,181.69
353 Schnell Dr / 772 River Bend Rd	9/11/2015	494,342.87	-	312,212.95	-	806,555.82
SE 1/4-23-137-49 & NW 1/4 SW 1/4 24-137-49 - Heitman	9/30/2015	1,328,151.00	-	-	-	1,328,151.00
350 Schnell Dr / 769 River Bend Rd	12/15/2015	491,024.01	-	279,237.35	-	770,261.36
365 Schnell Drive	1/7/2016	125,077.88	-			125,077.88
852, 856, 860, & 864 Riverbend Rd	1/11/2016	1,222,608.19	-	10,891.60		1,233,499.79
334 Schnell Dr / 751 River Bend Rd	1/15/2016	321,089.77	-	284,349.88	-	605,439.65
749 Riverbend Rd / 433 Trent Jones Dr	2/1/2016	598,885.43	-	469,875.64	-	1,068,761.07
326 Schnell Drive	2/19/2016	326,842.17	-	225,073.09	-	551,915.26
309 Schnell Dr / 325 Trent Jones Dr	5/12/2016	539,895.97	-	574,412.28	-	1,114,308.25
810 Riverbend Rd / 787 River Bend Rd	6/6/2016	672,125.84	-	640,625.43	-	1,312,751.27
833 Riverbend Rd / 446 Trent Jones Dr	7/14/2016	801,671.69	-	590,292.66	-	1,391,964.35
328 Schnell Dr / 347 Trent Jones Dr	7/14/2016	320,803.64	-	329,117.70	-	649,921.34
839 Riverbend Road	7/20/2016	1,775,311.60	-	10,631.50	-	1,785,943.10
332 Schnell Dr / 335 Trent Jones Dr	8/2/2016	328,639.47	-	356,643.81	-	685,283.28
317 Schnell Dr / 409 Trent Jones Dr	9/7/2016	548,393.52	-	558,413.52	-	1,106,807.04
330 Schnell Drive	10/4/2016	328,134.82	-	125,072.50	-	453,207.32
329 Schnell Dr / 417 Trent Jones Dr	10/4/2016	549,277.00	-	499,811.00	-	1,049,088.00
321 Schnell Dr / 410 Trent Jones Dr	10/7/2016	471,534.69	-	514,952.53	-	986,487.22
813 Riverbend Rd / 449 Trent Jones Dr	10/14/2016	660,997.62	-	797,937.65	-	1,458,935.27
325 Schnell Drive / 426 Trent Jones Dr	11/3/2016	403,498.66	-	402,935.97	-	806,434.63
844 Riverbend Road	11/11/2016	716,599.40	-	15,118.84	-	731,718.24
828 Riverbend Rd 341 Schnell Dr / 343 Trent Jones Dr	11/30/2016 12/8/2016	955,928.53	-	-	-	955,928.53 1,154,875.68
840 Riverbend Rd / 442 Trent Jones Dr		480,921.52	-	673,954.16	-	
816 Riverbend Rd / 441 Trent Jones Dr	12/21/2016	547,075.19 567,413.07	-	423,662.02	-	970,737.21
816 Riverbend Rd / 441 Trent Jones Dr 821 Riverbend Rd / 438 Trent Jones Dr	12/27/2016	567,413.07 580,617,35	-	338,694.70 331 100 87	-	906,107.77
805 Riverbend Rd / 776 River Bend Rd	1/13/2017	580,617.35	-	331,100.87	-	911,718.22
	2/10/2017	508,203.01		395,757.84	-	903,960.85
808 Riverbend Road / 254 South Schnell Dr	2/24/2017	713,814.95	-	533,475.96	-	1,247,290.91
338 Schnell Dr / 775 River Bend Rd	2/28/2017	560,402.15	-	407,961.34	-	968,363.49
313 Schnell Drive/ 413 Trent Jones Dr	4/7/2017	389,370.50	-	357,043.95	-	746,414.45
809 Riverbend Rd	5/3/2017	112,304.99	-	-	-	112,304.99
337 Schnell Dr / 353 Trent Jones Dr	5/17/2017	456,146.62	-	524,447.89	-	980,594.51
829 Riverbend Rd / 788 River Bend Rd 848 Riverbend Rd / 783 River Bend Rd	7/7/2017	1,056,438.13	-	1,383,489.59	-	2,439,927.72
817 Riverbend Road / 421 Trent Jones Dr	7/27/2017	781,361.81	-	1,410,330.68	-	2,191,692.49
817 Riverbend Road / 421 Trent Jones Dr 843 Riverbend Rd / 445 Trent Jones Dr	7/18/2017 9/21/2017	445,728.05 978,292.23	-	465,264.50 1,207,474.57	-	910,992.55 2,185,766.80

FM Metropolitan Area Flood Risk Management Project Lands Expense - Life To Date As of June 30, 2019

Proget Addres Date Price DepoRt Austance Procest Table 127 Observing Angebrank Marr 10072707 18.002.00 - - 19.200.00 127 Observing Angebrank Marr 10072707 18.002.40 - - 19.200.00 10702708 10.002.40 - - 19.200.00 19.200.00 10702708 10.002.40 - - 19.200.00 19.200.00 10702708 10.002.40 - 27.002.01 - 0.102.00 10702708 10.002.40 - 27.002.01 - 0.102.00 10702708 10.002.40 - 27.002.01 - 0.102.00 10712708 10.002.40 - 27.002.01 - 0.102.00 11714 4008 Mond 10.002.01 71.002.01 - 27.002.01 - 27.002.01 11714 4008 Mond - 10.002.01 - 27.002.01 - 27.002.01 - 27.002.01 11714 4008 Mond - <t< th=""><th></th><th>Purchase</th><th>Purchase</th><th>Earnest</th><th>Relocation</th><th>Sale</th><th></th></t<>		Purchase	Purchase	Earnest	Relocation	Sale		
364 AB3 Amenu Unive 1280016 11960120 - - 1990120 364 AB3 Amenu Unive 1477016 1300240 - - 1990120 367 Reviewer An 10772016 1300240 - - 1300240 367 Reviewer An 10772016 1300240 - - 1300240 368 Reviewer An 10772016 1007777 1007777 1007777 1007777 1007777 1007777 1007777 1007777 1007777 10077777 1007777 10077777	Property Address	Date	Price	Deposit	Assistance	Proceeds	Total	
B72 Person Brid H07/2018 H. 232-34 - - H. 1422-24 B73 Person Brid H07/2018 H. 232-34 - - H. 1422-14 B73 Person Bridger, Holon Hor Brydger, Horne - - H. 1320-14 B74 Bridger, Horne Person Brydger, Horne - - H. 1320-14 B74 Bridger, Horne Person Brydger, Horne - - 1533-24 B74 Hill 2014, Arg. Person Brydger, Horne - - 5059100 1747 Hill 2014, Arg. Stat. Stat. Science, Horne - - 5059100 1747 Hill 2014, Arg. Stat. Science, Horne - - 5059100 1744 Hill 2014, Arg. Stat. Science, Horne - - 5059100 1744 Hill 2014, Arg. Stat. Science, Horne - - 5059100 1744 Hill 2014, Arg. Stat. Science, Horne - - 4515201 1744 Hill 2014, Arg. Stat. Science, Horne - - 4515201 1744 Hill 2014, Arg. Stat. Science, Horne -	477 Oxbow Drive - OIN 9614 - Henry & Suzanne Mertz	10/27/2017	25,020.58	-	-	-	25,020.58	
B6P Reviewed Rd 10772016 10.022.4.3 . . . 10.022.4.3 Eme Reviewed Rd 10.022.4.3 10.022.4.3 Eme Reviewed Rd Rk Rkin Drwn, Pasca Ywa 725.0716 225.0217.4 . 22.011.302.4.3 Mere Buyens - Histon Drwn, Pasca Ywa 725.0716 22.0217.4 . 23.0217.4 . </td <td>354 &358 Schnell Drive</td> <td>12/6/2018</td> <td>199,512.06</td> <td>-</td> <td>-</td> <td>-</td> <td>199,512.06</td>	354 &358 Schnell Drive	12/6/2018	199,512.06	-	-	-	199,512.06	
BY Brechard Rd 10172076 13223.45 . 13223.45 Hern Buyots - Holson 4280.016 246,537.44 220.017.44 23.022.45 Hern Buyots - Netone 220.015 246,536.71 20.017.44 23.024.15 Hern Buyots - Netone 220.017 246,556.71 20.017.44 23.024.15 Hern Buyots - Netone 220.017 246,556.71 20.017.44 23.024.15 2014 Har Ave S 710.0017 20.000.00 4.448.71 91.03.024 1744 So Solves C 710.0017 20.000.00 4.448.71 91.03.024 1744 So Solves C 700.0012 20.001.02 20.001.02 20.001.02 20.001.02 1744 So Solves C 001.02.23 20.001.02 20.00	872 Riverbend Rd	10/17/2018	14,329.43	-	-	-	14,329.43	
Longity of Linkson Longity of Linkson Longity of Linkson TM65 Stord SE S	869 Riverbend Rd	10/17/2018	13,029.43	-		-	13,029.43	
1495 00715 198 4400015 76,77.76 2 200.77.4 133.322.0 1495 00716 198 77.00016 246,067.1 020.87.44 133.322.0 2417 124 Ar eS 77.00016 246,067.1 020.87.44 133.322.0 2417 124 Ar eS 77.00016 246,067.1 020.87.44 133.322.0 2417 124 Ar eS 5.000 100 100.938.05 1.52.97.81 133.022.00 1744 45 005 80-45 5.000 100 100.938.05 1.52.97.81 110.83.07.77.05 1744 45 005 80-56 5.000 1000 100.000 1000.000 100.000 1000.000 00.000.0000.000 100.000 0000.0000 110.000 00000.0000 100.000 0000.0000 100.000000000000 100.0000000000000000000000000000000000	873 Riverbend Rd	10/17/2018	13,029.43	-	-	-	13,029.43	
4465 and 4480 Kuba Dive, Peansa Trap 7,000016 2,62,65,71 . 92,817,44 . 33,87,4415 Maren Baynes, Nexas 71,200,016 7,000,016 7,000,016 7,000,016 5,000,00 5,000,00 10,000,00,00 10,000,00,00 10,000,00,00 10,000,00,00 10,000,00,00 10,000,00,00 10,000,00,00 10,000,00,00 10,000,00,00 10,000,00,00 10,000,00,00 10,000,00,00 10,000,00,00,00 10,000,00,00 10,000,00,00 10,000,00,00,00 10,000,00,00,00,00,00,00,00,00,00,00,00,	Home Buyouts - Hickson							
4465 and 4480 Kuba Dive, Peansa Trap 7,000016 2,62,65,71 . 92,817,44 . 33,87,4415 Maren Baynes, Nexas 71,200,016 7,000,016 7,000,016 7,000,016 5,000,00 5,000,00 10,000,00,00 10,000,00,00 10,000,00,00 10,000,00,00 10,000,00,00 10,000,00,00 10,000,00,00 10,000,00,00 10,000,00,00 10,000,00,00 10,000,00,00 10,000,00,00 10,000,00,00,00 10,000,00,00 10,000,00,00 10,000,00,00,00 10,000,00,00,00,00,00,00,00,00,00,00,00,	17/05 52pd St SE	4/29/2015	795 747 66		27 604 74		912 252 40	
2014 244 Avr.8 12020016 0.081:00 - - 0.081:00 21474 400 85 C. Campbel - ON 8411 222:0217 282.551:00 1103,382.56 1.03,3772.55 1746 201 85 C. Campbel - ON 8411 22:22:0217 282.551:00 - 4.442.81 86.327.81 4648 C. FB S. Interne, NO _ ON 8405 91702017 382.000 - 4.442.81 86.327.81 15:000 C. Constem, NO _ ON 8405 91702017 24.83.020.90 - - 2.443.020.90 15:000 C. Constem, NO _ ON 1055 111202017 24.81.77.89 - 2.443.020.90 17:004 FMB Buyota - Aguavita 101207 7 24.81.77.89 - 2.443.07.89 17:004 FMB Constem, No _ ON 1025 111202017 2.65.001 - 7.600.00 17:004 FMB Constem, No _ ON 1022 2.05017 2.05.000 - 7.600.00 17:004 FMB Constem, No _ ON 1022 2.05017 2.05.000 - 7.600.00 17:004 FMB Constem, No _ ON 1022 2.05017 2.05.000 - 7.600.00 17:004 FMB Constem, Constem, Interast Addition 3.05.000				-		-		
2014 244 Avr.8 12020016 0.081:00 - - 0.081:00 21474 400 85 C. Campbel - ON 8411 222:0217 282.551:00 1103,382.56 1.03,3772.55 1746 201 85 C. Campbel - ON 8411 22:22:0217 282.551:00 - 4.442.81 86.327.81 4648 C. FB S. Interne, NO _ ON 8405 91702017 382.000 - 4.442.81 86.327.81 15:000 C. Constem, NO _ ON 8405 91702017 24.83.020.90 - - 2.443.020.90 15:000 C. Constem, NO _ ON 1055 111202017 24.81.77.89 - 2.443.020.90 17:004 FMB Buyota - Aguavita 101207 7 24.81.77.89 - 2.443.07.89 17:004 FMB Constem, No _ ON 1025 111202017 2.65.001 - 7.600.00 17:004 FMB Constem, No _ ON 1022 2.05017 2.05.000 - 7.600.00 17:004 FMB Constem, No _ ON 1022 2.05017 2.05.000 - 7.600.00 17:004 FMB Constem, No _ ON 1022 2.05017 2.05.000 - 7.600.00 17:004 FMB Constem, Constem, Interast Addition 3.05.000	Home Buyouts - Horace							
11/17 400 SE - Campbel - 0N 403 2010017 221017 830.8100 - 1154.06.05 - 100017 2210 11/17 404 400 SE - Campbel - 0N 403 711.2017 90.90.5.00 - 5.4221 - 91.93.73.30 11/17 404 407 SE - Campbel - 0N 403 91.527.01 82.016.00 - 5.4221 - 91.93.73.30 11/17 404 407 SE - Campbel - 0N 403 91.527.01 82.016.00 - 5.423.00.00 - 4.73.30.00 11/16 400 11 500-0000000000 - 0N 1050 11/16 0017 - 3.300.00 - 5.93.53.00 - 5.93.57.73 11/16 400 11 500-0000000000 - 0N 1050 11/16 0017 - 4.81.00.00 - 2.41.81.00.00 - 2.41.81.00.00 11/16 401 12 520-0000000000000000000000000000000000		42/20/2040	50 004 00				50 004 00	
11466 498.5 SF. Campbell - 001 9411 221/2017 828.51.00 - 193.898.6 - 101.850.60 1744 20.01 655 - 1.000 - 1.000 (1000) 91.000 (1000) - 5.482.21 91.537.81 1744 20.01 655 - 1.000 - 1.000 (2000) 91.000 (1000) - 2.430.000 (1000) - 2.430.000 (1000) 15-000 - 2008-010 - 1.5000 - 2008-020 - Cossent _ 0.00 28.20 11/20017 2.430.000 (1000) - - 2.430.000 (1000) 1758 - PHIND Drev _ ON 1925 11/20017 2.450.000 (1000) - - 2.430.000 (1000) 1758 - PHIND Drev _ ON 1925 11/20017 2.400.010 (1000) - - 7.600.000 (1000) 1758 - PHIND Drev _ ON 1925 11/20017 2.400.010 (1000) - - 7.600.000 (1000) 1758 - PHIND Drev _ ON 1925 2.02017 2.000.00 (1000) - - 7.600.000 (1000) 1758 - PHIND Drev _ D				-	-	-		
11/24/2016 5.86. LehmerOM 1880/1980/2182 7/11/2017 993.935.00 - 5.86.281 - 915.372.31 4244.06 Off.merS 100, 94.005 91.7007 393.836.66 - - 393.936.66 4246.07 EHE 100.94005 91.7007 248.972.89 - - 248.972.89 5021 1/14 Aw. Southeast. Honce, N.D., ON 1955 121.80007 248.977.89 - - 248.977.89 1755 PHER Drev, ON 9832 114.2019 56.4.882.20 101.578.21 6.912.57 - 221.943.48 2561 1760 Aw 56.5 Johnson - ON 1922 200.017 216.930.01 - 7.500.00 - - 7.500.00 272 155 N.B. Burkins 41.932.016 75.000.00 - - 7.500.00 - 7.500.00 - - 5.600.00 - 5.600.00 - 5.600.00 - 5.600.00 - 5.600.00 - 5.600.00 - 5.600.00 - 5.600.00 - 5.600.00 - - 5.600.00 - - 5.600.00 - - 5.600.00 - - 5.600.00 - <				-		-		
11446 500 Steel S - Solt Young 9/12017 386,836.6 - - - 386,836.6 17580 Filter Due- OR \$327 382,030 583,025.70 382,030 - 382,030 - 589,000 - 589,151.00 - 589,151.00 - 589,151.00 - 589,151.00 - 589,151.00 - 589,151.00 - 589,151.00 - 589,151.00 - 589,151.00 - 589,151.00 - 589,151.00 - 589,151.00 - 589,151.00 - 589,151.00 - 589,151.00 - 221,51.20 - 221,51.20 - 221,51.20 - 0.10,578.21 - 0.07,747 1755 PHifer Dive_ORM \$382 - 101,071.40 7 7,000.00 - - 7,000.00 - - 7,000.00 - - 7,000.00 - - 7,000.00 - - 7,000.00 - - 5,000.00 - - 5,000.00 - - 5,000.00 - - - 5,000.00 - - - - - -	•			-		-		
448 0 18 1, Nuoze, N.D., ON \$905 9110001 417, 38, 200 50, 20001 50, 502, 200, 200, 200, 200, 200, 200, 2				_	5,402.01	_		
17580 PHBE Dive- OIN 5937 3.88001 505.525.00 3.8800.00 505.525.00 . 2.843,00.09 5031 FHBE Dive- OIN 5020 0.15000 C208-00.00 1.01170/21 2.84,077.80 . . 2.843,00.09 5031 FHBE Dive- OIN 5020 0.01012 1.01170/21 2.84,077.80 . . 2.84,077.80 2361 FHBE Dive- OIN 5020 2.802017 2.15,000.01 . . 2.84,077.80 . . 2.84,077.80 . . 2.84,077.80 . . 2.84,077.80 . . 2.84,077.80 . . 2.84,077.80 . . . 2.84,077.80 .				_	36 153 08	-		
11-000-02800-010 4 15-000-02800-020 - Cossene ON 228 & 230 11-0200 7 2483, 02059 - 0 10, 1755 - 1 - 2433, 02059 - 10, 1575 - 2 - 221, 943, 46 11-0200 7 248, 977, 88 - 10, 1575 - 2 - 221, 943, 46 11-0200 7 248, 977, 88 - 10, 1575 - 2 - 221, 943, 46 10-02014 7 4, 05, 0200 7 76, 0000 7 76, 0000 - 7 76, 0000 - 7 76, 0000 - 7 76, 0000 - 7 76, 0000 - 7 76, 0000 - 7 76, 0000 - 7 76, 0000 - 7 76, 0000 7 76, 0000 - 7 76, 0000 7 76, 0000 - 7 76, 0000 7 76, 0000 7 76, 0000 7 76, 0000 - 7 76, 0000 7 77, 9000 7 77				_		_		
5021 1713 Ave. Southeast, Nonce, ND_ON 1985 12182071 248.677.89 - - 248.677.89 Home Buyeuts - Argusville 2 2 260017 215.030.91 - 6.912.57 2 2 Home Buyeuts - Argusville 2								
17554 PHile Dhie, OM 3882. 1/14/2019 505,482.6 - 101,579.21 - 607,077.47 Home Supports - Argueville 2 2 2802017 216,030.90 - 0.501.257 - 221,034.84 Easements - Fargo 9 1098/2014 78,000.00 - - - 78,000.00 27.26 St N. Bonnem Terrace N 302/2015 50,000.00 - - - 80,000.00 Part of Lot S Block A R2 Urban Ranewal Addition 302/2015 50,000.00 - - - 80,000.00 Basements - Mohow 511/2016 500.00 - - - 80,000.00 Easements - Obow 000001/356 070 - Pearison 101/32014 55,500.00 - - 11/33,01.57 15.0000 00000000000000000000000000000000				-	-	-		
2351 173rd Ave SE - Johnson - ON 1222 262017 215,030.91 6,912.57 221,943.48 Easements - Fargo Part of Lot SE Logal Park T2 2nd SN - Bornern 109/2014 76,000.00 - - 76,000.00 72 2nd SN - Bornern 4173/2016 37,020.00 - - 37,020.00 72 2nd SN - Bornern 300/2016 5,558.00 - - 55,000.00 Peritor Family Family Family 700/200.00 - - 55,000.00 Peritor Family Family 500/00.00 - - 55,000.00 Easements - Victorion Intel Control Structure - - 55,000.00 Feldor Family Fam				-	101,579.21	-		
2351 173rd Ave SE - Johnson - ON 1222 286/2017 215,030.91 6,912.57 221,943.48 Easements - Fargo Pard Lot SE 15,200 Park 72 2m 51 N - Bornem 100/2014 76,000.00 - - 76,000.00 72 2m 51 N - Bornem 4173/2016 37,020.00 - - 37,020.00 9 Not Torse Condox - 2N Prenzo N 300/2016 55,588.00 - - 55,000.00 Part Lot SI Bock - 42 Urban Renewal Addition 315/2018 55,000.00 - - 55,000.00 Easements - Vickson 101/32014 55,500.00 - - 55,000.00 Easements - Oversion Intel Control Structure 61/2016 - - - 1.113.101.57 - 1.113.101.57 - 1.17.392.29 - 1.17.392.29 - 1.17.392.29 - 1.17.392.29 - 1.17.392.29 - 1.17.392.29 - 1.77.392.29 - - - - - - - - - - - - - - - - - -	Hanna Danarata Anno 19		-		·			
Easements - Pargo Easements - Pargo Pard et al SE Zagal Park 22 and SI N- Softmenn 1092014 76,000.00 - - 77,000.00 Ock Terrace Condos - 2N Ferrace N 300,02016 5,558.00 - - 5,558.00 Dertho Tamily Farras, Terrace Condos - 2N Ferrace N 3022016 5,558.00 - - 5,558.00 Part of LaS Block 4 R2 Utans Renewal Addition 3252015 5,558.00 - - 5,500.00 Easements - Othow 01/132014 55.500.00 - - 55.500.00 Easements - Othow 101/132014 55.500.00 - - 1.1131.015.7 Dotow Parcel 57.00001-03364-070 - Pearson 101/132016 1173.901.27 - 1.1131.015.7 16.4000-0272400-000 - Shonzaptau 61/2016 1.113.101.57 - 1.1131.015.7 16.4000-027400-000 - Shonzaptau 61/2016 1.113.101.57 - 1.2243.06 Southwatt corner of County Nead 17 8 and 12.04 Add000.00580-0004 62/2017 2.243.06 - 2.243.06 Southwatt corner of County Nead 17 8 and 12.04 Add000.00580-0004		2/6/2017	215 020 04		6 010 57		224 042 40	
Instan Link SE Zapal Pak 1098014 78,000.00 - - 76,000.00 Oak Farao Condos, -2 N France N 30,02016 5,588.00 - - 5,000.00 Parcho Family Fame, 3022016 5,588.00 - - 5,000.00 Parcho Family Fame, 3022016 5,588.00 - - 5,000.00 Parcho Family Fame, 3022016 5,000.00 - - 5,000.00 Pasements - Newsion Hiel Control Structure - - 55,500.00 - - 55,500.00 Essements - Newsion Hiel Control Structure - - - 1.113,101.57 - - 1.77,392.29 16-0000 Q200:00-00- Coasenta 61/2016 - - - 1.77,392.29 - 1.77,392.29 - 1.77,392.29 - 1.77,392.29 - 1.77,392.29 - 1.77,392.29 - 1.77,392.29 - 1.75,500 - - 1.75,500 - - 1.75,500 - - 1.75,500 - - <td></td> <td>2/0/2017</td> <td>∠15,030.91</td> <td>-</td> <td>0,912.57</td> <td>-</td> <td>221,943.48</td>		2/0/2017	∠15,030.91	-	0,912.57	-	221,943.48	
72 2b 31 N. Borniem 4132016 37,020,00 - - 37,020,00 Perch Family Famis, 3252015 55,000,00 - - 55,88,00 Parch Lot 3 Block 4 R2 Urban Renewal Addition 3152018 336,108,00 386,108,00 386,000,00 Essements - Hickson - - - 50,000,00 36,000,00 Essements - Othow - - - 55,500,00 - - - 55,500,00 Essements - Othow Family Exonol - Sawagau 61/2016 - </td <td></td> <td>40/0/2011</td> <td>70 000 00</td> <td></td> <td></td> <td></td> <td>70 000 00</td>		40/0/2011	70 000 00				70 000 00	
Dak Terace Condos: 2.N Terace N 300/2016 5.588.00 - - - 5.588.00 Parcho Family, Findson 315/2018 336.108.00 - - 5.588.00 - - 5.588.00 - - 5.588.00 - - 5.588.00 - - 5.588.00 - - - 5.588.00 - - - 5.588.00 - - 5.500.00 5.500.00 5.500.00 - - 5.500.00 - - 5.550.00 - 5.550.00 - - 5.550.00 -	-			-	-	-		
Fracth Pamily Family, F				-		-		
Part of Lot 3 Block 4 R2 Urban Renewal Addition 315/2018 336,108.00 336,108.00 Easements - Hickson Filt 5/11/2016 500.00 500.00 Easements - Obersion Intel Control Structure 10/13/2014 55,500.00 - - 55,500.00 Easements - Diversion Intel Control Structure 10/13/2014 55,500.00 - <t< td=""><td></td><td></td><td></td><td>-</td><td></td><td>-</td><td></td></t<>				-		-		
Essements - Hickson Filt2016 500.00 500.00 Essements - Okov 10/13/2014 55.500.00 - - 55.500.00 Essements - Diversion Initel Control Structure 10/13/2014 55.500.00 - - 55.500.00 Essements - Diversion Initel Control Structure 6/12/2016 -	-			-	-	-		
Hickson Village Lot 8 BLK 11 5/11/2016 500.00 500.00 Easements - Obsew 10/13/2014 55,500.00 - - 55,500.00 Easements - Diversion Intel Control Structure 6//2016 - - - 55,500.00 Easements - Diversion Intel Control Structure 6//2016 - - - - 55,500.00 Easements - Diversion Intel Control Structure 6//2016 - <td>Part of Lot 3 Block 4 R2 Urban Renewal Addition</td> <td>3/15/2018</td> <td>336,108.00</td> <td></td> <td></td> <td></td> <td>336,108.00</td>	Part of Lot 3 Block 4 R2 Urban Renewal Addition	3/15/2018	336,108.00				336,108.00	
Easements - Obcow 10/13/2014 55,500.00 - - 55,500.00 Easements - Diversion Inlet Control Structure 6/1/2016 - - - 55,500.00 Easements - Diversion Inlet Control Structure 6/1/2016 - - - - 15-000-02670-000 - Sauvageau 6/1/2016 1/13/2017 2/2.43.06 - - 2/2.43.06 15-141-49 NV1/4 16(0.00 AC *1/2.31-98 COMB FRM 44-0000-00580-000 & 6/202017 32.340.00 - - 3/2.340.00 SourWaset control County Road 17 S and 112th Avenue S (condemnation) - SAUVAGEAU LIFE EST. - - 1.755.00 - - 1.755.00 Easements - Minesota - 1.755.00 - - 1.000.00 Easements - Neocometer - - - 1.755.00 - 1.500.00 Easements - Minesota - 1.755.00 - - 1.500.00 Et // 11.14-0.50 (Rgmond Top, ND) - Ueland 1/2/2/214 1.542.370.79 - 1.542.370.79 Thask NV/4 / 1.402.00 (Rgmond Top, ND) - Ueland<	Easements - Hickson							
Dxbow Parcel 57-0000-10356-070 - Pearson 10/13/2014 55,500.00 - - 55,500.00 Easements - Diversion Inlet Control Structure 6//2016 - - - - 1.113,101.57 64-0000-02700.00 - Savageau 6//2016 1.113,101.57 - - 1.77,399.29 - - 1.77,399.29 - - 2.243.06 - 2.243.06 - 2.243.06 - 2.243.06 - 2.243.06 - 2.243.06 - 2.243.06 - 2.243.00 - - 2.243.00 - - 1.755.00 - - 1.755.00 - - 1.755.00 - - 1.755.00 - - 1.755.00 - - 1.755.00 - - 1.755.00 - - 1.755.00 - - 1.755.00 - 1.755.00 - 1.755.00 - 1.500.00 - 1.500.00 - 1.500.00 - 1.500.00 - 1.500.00 - 1.500.00	Hickson Village Lot 8 BLK 11	5/11/2016	500.00				500.00	
Easements - Diversion Inlet Control Structure 6/1/2016 - - - 15-0000-02690-020 - Cossette 6/1/2016 1,113,101.57 - - 1,113,101.57 64-0000-027/00-000 Dubord 9/15/2016 1,113,101.57 - - 1,113,101.57 64-0000-027/00-00 Cubord 9/15/2016 1,113,101.57 - - 2,243.06 51-141-45 WIV4 160.00 AC **12:31-98 COMB FRM 44-0000-00580-000 & 6/20/2017 3,234.00 - - 3,244.00 Southwest corner of Courty Result TS and 112th Avenue S (comdemnation)- 5/20/2017 3,234.00 - - 1,755.00 - 1,755.00 Easements - Minesota - - - 1,500.00 - 1,500.00 Easements - Minesota - - - 1,500.00 - 1,542,370.79 Familand Purchases - - - - 1,542,370.79 Stracts NU14 (Raymond Twp). Diekinger 4/174/2014 1,583,230.00 - - 1,542,370.79 Y112 SE 14 4/1140-50, Nt 1	Easements - Oxbow							
15-0000-02930-000 - Cossette 6/1/2016 - - - 64-0000-027300-000 - Duboard 6/1/2016 1,113,101.57 - - 1,113,101.57 64-0000-02700-00 - Duboard 9/15/2016 1,77,399.29 - - 2,243.06 51-141-48 NW14 160.00 AC **12-31-98 COMB FRM 44-0000-00580-000 & A 620/2017 32.340.00 - - 32,340.00 Southwest come of Courty Read 17 S and 112th Avenue S (comdemnation)- 5.02/2017 32.340.00 - - 32,340.00 Southwest come of Courty Read 17 S and 112th Avenue S (comdemnation)- 1,755.00 - - 1,755.00 Easements - Piezometer - 1,755.00 - - 1,500.00 Easements - Minesota - - 1,542,370.79 - 1,542,370.79 Familand Purchases - - - - 1,542,370.79 Status in the E1/2-2137-49 - SortyMater 1/2/2014 1,583,473 TS 1,4749 - SortyMater 1,562,0400 - - 1,563,623.000 11:14:050 NH2(Raymond Twp) - Diekrager 4/15/2014 91,281.19 - 91,281.19 - 91,281.99 - <td< td=""><td>Oxbow Parcel 57-0000-10356-070 - Pearson</td><td>10/13/2014</td><td>55,500.00</td><td>-</td><td>-</td><td>-</td><td>55,500.00</td></td<>	Oxbow Parcel 57-0000-10356-070 - Pearson	10/13/2014	55,500.00	-	-	-	55,500.00	
64-000-02730-000 - Sauvageau 61/2016 1,113,101,57 - - 1,113,101,57 64-0000-02700-000 - Duband 915/2016 177,399.29 - - 2,243.06 55-141-40 NW141 160.00 AC **12.31-80 COMB FRM 44-0000-00580-000 & 62/02017 32,340.00 - - 32,340.00 Southwest corner of County Road 17 S and 112th Avenue S (comdemnation) - SAVARGA ULTE FE ST. - - - 32,340.00 SUVARGA ULTE FE ST. - - - - 1,755.00 - - 1,550.00 Easements - Piezometer - 1,755.00 - - 1,500.00 - 1,500.00 Easements - Ninesota 10/14/2016 1,542,370.79 - - 1,562,370.79 Farmiand Purchases - 1/24/2014 959,840.00 - - 959,840.00 51/1051/208600997) 10/14/2016 1,524,370.79 - - 1,636,230.00 11-140-50 (Raymond Twp, ND) - Ueland 1/24/2014 959,840.00 - - 959,840.00 11-140-50 NE1/4 (Raymond Twp). Diekrager 4/15/2014 991,128.19 - - <td< td=""><td>Easements - Diversion Inlet Control Structure</td><td></td><td></td><td></td><td></td><td></td><td></td></td<>	Easements - Diversion Inlet Control Structure							
64-000-02730-000 - Sauvageau 61/2016 1.113.101.57 - - 1.113.101.57 64-0000-02700-000 - Dubord 91/52016 177.399.29 - - 2.243.06 51-414 - 6B WV141 160.00 AC **12-31.98 COMB FRM 44-000-00580-000 & 62/02017 32.340.00 - - 32.340.00 Southwest corner of County Road 17 S and 12th Avenue S (condemnation) - Southwest corner of County Road 17 S and 12th Avenue S (condemnation) - Southwest corner of County Road 17 S and 12th Avenue S (condemnation) - Southwest corner of County Road 17 S and 12th Avenue S (condemnation) - Southwest corner of County Road 17 S and 12th Avenue S (condemnation) - Southwest corner of County Road 17 S and 12th Avenue S (condemnation) - Southwest corner of County Road 17 S and 12th Avenue S (condemnation) - Southwest corner of County Road 17 S and 12th Avenue S (condemnation) - Southwest corner of County Road 17 S and 12th Avenue S (condemnation) - Southwest corner of County Road 17 S and 12th Avenue S (condemnation) - Southwest corner of County Road 17 S and 12th Avenue S (condemnation) - Southwest corner of County Road 17 S and 12th Avenue S (condemnation) - Southwest corner of County Road 17 S and 12th Avenue S (condemnation) - Southwest corner of County Road 17 S and 12th Avenue S (condemnation) - Southwest corner of County Road 17 S and 12th Avenue S (condemnation) - Southwest corner of County Road 17 S and 12th Avenue S (condemnation) - Southwest corner of County Road 17 S and 12th Avenue S (condemnation) - Southwest corner of County Road 17 S and 12th Avenue S (condemnation) - Southwest corner of County Road 17 S and 12th Avenue S (condemnation) - Southwest corner of Southwest corner of County Road 17 S and 12th Avenue S (co	15-0000-02690-020 - Cossette	6/1/2016	-	-	-	-	-	
64-000-02700-002-10-bload 9/15/2016 177,399.29 - - 177,399.29 64-0000-02700-010- Rheatt 131/2017 2,243.06 - - 2,243.00 64-0000-2000-010- Rheatt 131/2017 2,243.06 - - 3,234.0.0 SAUVAGEAU LIFE EST. - - - 1,755.00 B363 AF 3TS E- Buster Farms LLLP 1,755.00 - - 1,755.00 Easements - Niesota - - - 1,550.00 Easements - Minesota - - - 1,560.00 Easements - Minesota - - - 1,562.370.79 Fandard Purchases - - - 1,562.370.79 Farstis mit E 1/22-137 49- SorbyMaier 10/14/2016 1,542.370.79 - - 1,562.370.79 Farstis mit E 1/22-137 49- SorbyMaier 10/14/2016 1,542.370.79 - - 1,562.370.79 SE 14 11-140-50 (Raymond Twp, ND)- Ueland 1/20/2014 959,840.00 - - 959,840.00 STractis mit E 1/22-137 49- SorbyMaier 10/14/2016 1,542.370.79 - - 1,565			1.113.101.57	-	-	-	1.113.101.57	
15-141-49 NW1/4 16:00 AC ***12-31-96 COME FRM 44-0000-00580-00 & 40000-00500-000 & Larson Trust (Nygron) 6/20/2017 32,340.00 - - 32,340.00 Southwest corner of County Road 17 S and 112th Avenue S (condemnation) - SAUVAGEAU LIFE EST. 6/20/2017 32,340.00 - - 1,755.00 Easements - Piezometer 1,755.00 - - 1,550.00 Easements - Minesota - - 1,560.00 Easements - Minesota - - 1,542,370.79 Familard Purchases 1/0/14/2016 1,542,370.79 - - 1,542,370.79 Familard Purchases 1/20/2014 959,840.00 - - 959,840.00 St 14.011-04-50 (Raymond Twp, ND) - Ueland 1/20/2014 1,636,230.00 - - 1,636,230.00 St 14.015-04-050 (Raymond Twp) - Diekrager 4/15/2014 959,840.00 - - 959,840.00 St 14.015-050 (Raymond Twp) - Diekrager 4/15/2014 959,840.00 - - 950,840.00 St 14.015-060 (Raymond Twp) - Diekrager 4/15/2014 959,840.00 - - 943,850.05 St 14.015-060 (Raymond Twp) - Diekrager 4/15/2014	64-0000-027400-000 - Duboard	9/15/2016	177,399.29	-	-	-	177,399.29	
44-0000-00570-000 - Larson Trust (Nygren) 6/20/2017 32,340.00 - - 32,340.00 Southwest corner of County Road 17 S and 112th Avenue S (comdemnation) - 1,755.00 - - 1,755.00 Easements - Piezometer 1,755.00 - - 1,755.00 Easements - Minesota 3/13/2017 1,500.00 - - 1,755.00 Easements - Minesota - - 1,500.00 - - 1,500.00 Famland Purchases - - - - 1,542,370.79 - - 1,542,370.79 SE 1/4 11-140-50 (Raymond Twp, ND) - Ueland 1/20/2014 959,840.00 - - 1,636,230.00 2 Tractis In the 1/2-2/37-49 - SorbyMaier 1/24/2014 1,636,230.00 - - 3,458,980.70 911-140-50 NE1/4 (Raymond Twp) - Diekrager 4/15/2014 991,128.19 - - 991,128.19 W1 1/4 36-141-50 - Morson 5/7/2014 943,860.05 - - 943,860.05 W1 1/4 1/4-50 - Hoglund 1/02/32014 943,860.05 - - 943,860.05 W1 1/4 1/4-50 - Hoglund 1/02/32014	64-0000-02700-010 - Rheault	1/31/2017	2,243.06	-	-	-	2,243.06	
Southwest corner of County Road 17 S and 112th Avenue S (comdemnation) - SAUVAGEAU LIPE EST. I I I 1,755.00 I I Baster Farms LLLP I,755.00 I Estements - Piezometer 67-0000-12719-010 - Adams - OIN-1201 3/13/2017 1,500.00 Estements - Minesota Askegaard Hope Partnership 1/2/2/014 1,542,370.79 - - Farmland Purchases SE 1/4 11-140-50 (Raymond Twp, ND) - Ueland 1/20/2014 9,59,840.00 - - 9,59,840.00 2 Tracts in the 17/2-2137 4P - SortyMaier 1/24/2014 1,636,230.00 - - - 3,458,980.00 0.2114/2014 3,458,980.70 - - 3,458,980.70 1/24/2014 3,458,980.70 - - 3,458,980.70 - <td colsp<="" td=""><td>15-141-49 NW1/4 160.00 AC **12-31-98 COMB FRM 44-0000-00580-000 &</td><td></td><td></td><td></td><td></td><td></td><td></td></td>	<td>15-141-49 NW1/4 160.00 AC **12-31-98 COMB FRM 44-0000-00580-000 &</td> <td></td> <td></td> <td></td> <td></td> <td></td> <td></td>	15-141-49 NW1/4 160.00 AC **12-31-98 COMB FRM 44-0000-00580-000 &						
SAUVAGEAU LIFE EST. - - - - 16835 47 ST SE - Buster Farms LLLP 1,755.00 - - 1,755.00 Easements - Piezometer - - 1,500.00 Easements - Minesota 3/13/2017 1,500.00 - - 1,500.00 Easements - Minesota - - 1,542,370.79 - - 1,542,370.79 Farnland Purchases - - 1,242,014 1,636,230.00 - - 1,542,370.79 SE 1/4 11-140-50 (Raymond Twp, ND) - Ueland 1/20/2014 959,840.00 - - 1,563,6230.00 2 Tracts In the 1/2-2-137-49 - Sortby/Maier 1/24/2014 1,636,230.00 - - 1,636,230.00 3 Tracts NW14 1-140-50, Kagnond Twp) - Diekrager 2/18/2014 3,468,980.70 - - 3,458,980.70 11-140-50 NE1/4 (Raymond Twp) - Diekrager 2/18/2014 941,28.19 - - 943,3660.05 W1 1/3 451-14 - 50 - Monson 5/13/2014 321,386.00 - - 23,23,886.00 W1 1/4 1-14-50 - Monson 5/13/2014 321,386.00 - - 24,862.22		6/20/2017	32,340.00	-	-	-	32,340.00	
16835 47 ST SE - Buster Farms LLLP 1,755.00 - - 1,755.00 Easements - Plezometer 67-0000-12719-010 - Adams - OIN-1201 3/13/2017 1,500.00 - - 1,500.00 Easements - Minesota Askegaard Hope Partnership 10/14/2016 1,542,370.79 - - - 1,542,370.79 Farmland Purchases SE 1/4 11-140-50 (Raymond Twp, ND) - Ueland 1/20/2014 959,840.00 - - - 959,860.00 2/18/2014 1,636,230.00 - - - 1,636,230.00 2/18/2014 3,458,980.70 - - - 3,458,980.70 0.1/14/0-50, NB/14 (Raymond Twp) - Diekrager 4/15/2014 991,128.19 - - 943,560.05 1/14/2016 3/13/2014 321,386.00 - - 943,560.05 0.1/21/2014 943,560.05 - - 943,560.05 0.1/21/2014 943,560.05 - - 943,560.05 - - 943,560.05 - - 943								
Easements - Piezometer 67-0000-12719-010 - Adams - OIN-1201 3/13/2017 1,500.00 - - 1,500.00 Easements - Minesota Askegaard Hope Partnership 10/14/2016 1,542,370.79 - - 1,542,370.79 Farnland Purchases E 1/21/140-50 (Raymond Twp, ND) - Ueland 1/20/2014 959,840.00 - - 959,840.00 2 55 1/411-140-50 (Raymond Twp, ND) - Ueland 1/24/2014 1,636,230.00 - - 1,636,230.00 3 Tracts in the E 1/2-137-49 - SorbyMaier 1/24/2014 3,458,980.70 - - 3,458,980.70 011-140-50 NE114 (Raymond Twp) - Diekrager 2/18/2014 3,458,980.70 - - 3,458,980.70 11/44-50 NE114 (Raymond Twp) - Diekrager 5/17/2014 941,386.00 - - 3,458,980.70 V1/2 E 11/44-50 - Notson - - 3,458,980.70 - - 3,458,980.70 V1/2 E 1/1/24/2014 3,458,980.70			-	-	-	-	-	
67-0000-12719-010 - Adams - OIN-1201 3/13/2017 1,500.00 - - 1,500.00 Easements - Minesota Askegaard Hope Partnership 10/14/2016 1,542,370.79 - - 1,542,370.79 Farmland Purchases SE 1/4 11-140-50 (Raymond Twp, ND) - Ueland 1/20/2014 959,840.00 - - 959,840.00 2 Tracts in the E 1/2-2-137-49 - Sorby/Maier 1/20/2014 1,636,230.00 - - 1,636,230.00 0511,0512,0880,0897) 2/18/2014 3,458,980.70 - - 3,458,980.70 011-140-50 NE1/4 (Raymond Twp) - Diekrager 4/15/2014 991,128.19 - 991,128.19 NW 1/4 36-141-50 - Monson 5/7/2014 321,386.00 - - 321,386.00 SW 1/4 2-140-50 - Hoglund 10/23/2014 981,706.03 - - 983,706.03 SW 1/4 2-140-50 - Rust 10/23/2014 948,782.22 - - 948,780.22 SW 1/4 2-141-40-50 - Hoglund 10/23/2014 948,782.22 - - 943,680.05 Starts in Wirk 4 & Lot 4A - Pile 3/4/2015 549,108.00	16835 47 ST SE - Buster Farms LLLP		1,755.00	-	-	-	1,755.00	
Easements - Minesota Interview Interview <thinterview< th=""></thinterview<>								
Askegaard Hope Partnership 10/14/2016 1,542,370.79 - - 1,542,370.79 Farmland Purchases Index provided and provided an	67-0000-12719-010 - Adams - OIN-1201	3/13/2017	1,500.00	-	-	-	1,500.00	
Farmand Purchases 1/20/2014 959,840.00 - - 959,840.00 SE 1/4 11-140-50 (Raymond Twp, ND) - Ueland 1/24/2014 1,636,230.00 - - 1,636,230.00 3 Tracts NW1/4 1-140-50, NW1/4 11-140-50, & S1/2 25-141-50 - Rust (OINs 2/18/2014 3,458,980.70 - - 3,458,980.70 0511.0512.0880.0897) 2/18/2014 3,458,980.70 - - 3,458,980.70 11-140-50 NW1/4 11-140-50, a S1/2 25-141-50 - Rust (OINs 2/18/2014 3,458,980.70 - - 3,458,980.70 V11-4050 NE1/4 (Raymond Twp) - Diekrager 4/15/2014 991,128.19 - - 9943,560.05 W1 1/3 45-141-50 - Monson 5/7/2014 943,560.05 - - 943,560.05 W1 1/2 SE 1/4 SW 1/4 & SW 1/4 SW 1/4 2-137-49 - Gorder 5/13/2014 321,386.00 - - 321,386.00 SW 1/4 2-140-50 - Hoglund 10/29/2014 948,760.22 - 948,760.23 948,762.22 - 948,760.23 SW 1/4 2-140-50 - Rust 10/29/2014 955,901.00 - - 945,901.00 -	Easements - Minesota							
SE 1/4 11-140-50 (Raymond Twp, ND) - Ueland 1/20/2014 959,840.00 - - 959,840.00 2 Tracts in the E 1/2-2-137-49 - Sorby/Maier 1/24/2014 1,636,230.00 - - 1,636,230.00 3 Tracts NW1/4 11-140-50, W 1/4 11-140-50, & S1/2 25-141-50 - Rust (OINs 2/18/2014 3,458,980.70 - - 3,458,980.70 0511,0512,0880,0897) 2/18/2014 3,458,980.70 - - 991,128.19 NW 1/4 36-141-50 - Monson 5/7/2014 943,560.05 - - 943,566.05 W 1/2 SE 1/4 SW 1/4 SW 1/4 2-137-49 - Gorder 5/1/3/2014 321,386.00 - - 321,386.00 SW 1/4 -11-40-50 - Hoglund 10/23/2014 948,762.22 - - 948,766.03 NW 1/4 14-140-50 - Hoglund 10/23/2014 948,782.22 - - 948,782.22 SW 1/4 2-140-50 - Rust 10/29/2014 955,901.00 - - 955,901.00 2-140-50 S 1/2 of NW 1/4 & Lot 4A - Pile 3/25/2015 594,108.00 - - 454,108.00 Feroho Family Farms, 3/25/2015 464	Askegaard Hope Partnership	10/14/2016	1,542,370.79	-	-	-	1,542,370.79	
2 Tracts in the E 1/2-2-137-49 - Sorby/Maier 1/24/2014 1,636,230.00 - - - 1,636,230.00 3 Tracts NW1/4 11-140-50, NW1/4 11-140-50, & S1/2 25-141-50 - Rust (OINS 2/18/2014 3,458,980.70 - - 3,458,980.70 0511,0512,0880,0897) 2/18/2014 3,458,980.70 - - 991,128.19 NW 1/4 36-141-50 - Monson 5/7/2014 943,560.05 - - 943,560.05 W 1/4 36-141-50 - Hoglund 7/21/2014 989,706.03 - - 989,706.03 SW 1/4 -11-140-50 - Hoglund 7/21/2014 989,706.03 - - 948,762.22 SW 1/4 -14-04-50 - Rust 10/23/2014 945,901.00 - - 948,762.22 SW 1/4 -14-04-50 - Rust 10/23/2014 948,782.22 - - 948,762.03 SW 1/4 -21-40-50 - Rust 10/23/2014 948,782.22 - - 948,762.03 SW 1/4 -21-40-50 - Rust 10/23/2014 948,702.02 - - 948,702.03 SW 1/4 -21-40-50 - Rust 10/23/2014 948,702.02 - - 948,702.03 SW 1/4 -21-40-50 - Rust 3/2/2015 <td>Farmland Purchases</td> <td></td> <td></td> <td></td> <td></td> <td></td> <td></td>	Farmland Purchases							
2 Tracts in the E 1/2-2-137-49 - Sorby/Maier 1/24/2014 1,636,230.00 - - - 1,636,230.00 3 Tracts NW1/4 11-140-50, NW1/4 11-140-50, & S1/2 25-141-50 - Rust (OINS 2/18/2014 3,458,980.70 - - 3,458,980.70 0511,0512,0880,0897) 2/18/2014 3,458,980.70 - - 991,128.19 NW 1/4 36-141-50 - Monson 5/7/2014 943,560.05 - - 943,560.05 W 1/4 36-141-50 - Hoglund 7/21/2014 989,706.03 - - 989,706.03 SW 1/4 -11-140-50 - Hoglund 7/21/2014 989,706.03 - - 948,762.22 SW 1/4 -14-04-50 - Rust 10/23/2014 945,901.00 - - 948,762.22 SW 1/4 -14-04-50 - Rust 10/23/2014 948,782.22 - - 948,762.03 SW 1/4 -21-40-50 - Rust 10/23/2014 948,782.22 - - 948,762.03 SW 1/4 -21-40-50 - Rust 10/23/2014 948,702.02 - - 948,702.03 SW 1/4 -21-40-50 - Rust 10/23/2014 948,702.02 - - 948,702.03 SW 1/4 -21-40-50 - Rust 3/2/2015 <td>SE 1/4 11-140-50 (Raymond Twp, ND) - Ueland</td> <td>1/20/2014</td> <td>959,840.00</td> <td>-</td> <td>-</td> <td>-</td> <td>959,840.00</td>	SE 1/4 11-140-50 (Raymond Twp, ND) - Ueland	1/20/2014	959,840.00	-	-	-	959,840.00	
0511,0512,0880,0897) 2/18/2014 3,458,980.70 - - 3,458,980.70 11-140-50 NE1/4 (Raymond Twp) - Diekrager 4/15/2014 991,128.19 - - 991,128.19 NW 1/4 36-141-50 - Monson 5/7/2014 943,560.05 - - 943,560.05 W 1/2 SE 1/4 SW 1/		1/24/2014		-	-	-		
11-140-50 NE1/4 (Raymond Twp) - Diekrager 4/15/2014 991,128.19 - - 991,128.19 NW 1/4 36-141-50 - Monson 5/7/2014 943,560.05 - - 943,560.05 W 1/2 SE 1/4 SW 1/4 & SW 1/4 & SW 1/4 2-137-49 - Gorder 5/13/2014 321,386.00 - - 989,706.03 SW 1/4-11-140-50 - Hoglund 7/21/2014 988,706.03 - - 989,706.03 SW 1/4 2-140-50 - Rust 10/23/2014 948,782.22 - - 988,706.03 SW 1/4 2-140-50 - Rust 10/23/2014 948,782.22 - - 955,901.00 2-140-50 S 1/2 of NW 1/4 & Lot 4A - Pile 3/4/2015 594,108.00 - - 9594,108.00 Fercho Family Farms, 3/25/2015 464,600.00 - - 464,600.00 W 1/4 2-141-49 - Heiden 4/24/2015 433,409.00 - - 433,409.00 (Raymond Twp) - Subdivision: Part of Sec. 23., Less Gust Sub and Jason Sub 6/17/2015 359,071.00 - - 339,071.00 15-141-49 NW1/4 160.00 AC **12-31-98 COMB FRM 44-0000-00580-000 & 4 - - - 291,840.00 - - <	3 Tracts NW1/4 1-140-50, NW1/4 11-140-50, & S1/2 25-141-50 - Rust (OINs							
NW 1/4 36-141-50 - Monson 5/7/2014 943,560.05 - - 943,560.05 W 1/2 SE 1/4 SW 1/4 & SW 1/4 & SW 1/4 SW 1/4 2-137-49 - Gorder 5/13/2014 321,386.00 - - 321,386.00 SW 1/2 SE 1/4 SW 1/4 & SW 1/4 & SW 1/4 2-137-49 - Gorder 5/13/2014 321,386.00 - - 321,386.00 SW 1/4 -11-140-50 - Hoglund 7/21/2014 989,706.03 - - 989,706.03 NW 1/4 14-140-50 - Hoglund 10/23/2014 948,782.22 - - 948,782.22 SW 1/4 2-140-50 - Rust 10/29/2014 955,901.00 - - 955,901.00 2-140-50 S 1/2 of NW 1/4 & Lot 4A - Pile 3/4/2015 594,108.00 - - 9464,600.00 VI 1/2 NW 1/4 2-141-49 - Heiden 4/24/2015 433,409.00 - - 464,600.00 (Raymond Twp) - Subdivision: Part of 23-140-50, 155.82 acres - Henke 6/17/2015 857,144.00 - - 339,071.00 T140N R50W - Henke 6/17/2015 339,071.00 - - 339,071.00 T140N R50W - Henke 6/20/2017 291,840.00 - - 291,840.00 64-0000-00570-0	0511,0512,0880,0897)	2/18/2014	3,458,980.70	-	-	-	3,458,980.70	
NW 1/4 36-141-50 - Monson 5/7/2014 943,560.05 - - 943,560.05 W 1/2 SE 1/4 SW 1/4 & SW 1/4 & SW 1/4 SW 1/4 2-137-49 - Gorder 5/13/2014 321,386.00 - - 321,386.00 SW 1/2 SE 1/4 SW 1/4 & SW 1/4 & SW 1/4 2-137-49 - Gorder 5/13/2014 921,386.00 - - 989,706.03 SW 1/4 11-140-50 - Hoglund 10/23/2014 948,782.22 - - 989,706.03 NW 1/4 14-140-50 - Hoglund 10/23/2014 948,782.22 - - 989,706.03 SW 1/4 2-140-50 - Rust 10/29/2014 955,901.00 - - 955,901.00 2-140-50 S 1/2 of NW 1/4 & Lot 4A - Pile 3/4/2015 594,108.00 - - 9594,108.00 Fercho Family Farms, 3/25/2015 464,600.00 - - 464,600.00 W 1/2 NW 1/4 2-141-49 - Heiden 4/24/2015 433,409.00 - - 433,409.00 (Raymond Twp) - Subdivision: Part of Sec. 23., Less Gust Sub and Jason Sub - - - 339,071.00 T140N R50W - Henke 6/17/2015 339,071.00 - - - 339,071.00 15-141-49 NW1/4	11-140-50 NE1/4 (Raymond Twp) - Diekrager	4/15/2014	991,128.19	-	-	-	991,128.19	
W 1/2 SE 1/4 SW 1/4 & SW 1/4 & SW 1/4 W 1/4 2.137-49 - Gorder 5/13/2014 321,386.00 - - - 321,386.00 SW 1/4-11-140-50 - Hoglund 7/21/2014 989,706.03 - - 989,706.03 NW 1/4 14-140-50 - Hoglund 10/23/2014 948,782.22 - - 948,782.20 SW 1/4 2-140-50 - Rust 10/29/2014 955,901.00 - - 955,901.00 SV 1/4 2-140-50 - Rust 3/4/2015 594,108.00 - - 959,501.08.00 Fercho Family Farms, 3/25/2015 464,600.00 - - 464,600.00 W 1/2 NW 1/4 & Lot 4A - Pile 3/25/2015 433,409.00 - - 464,600.00 (Raymond Twp) - Subdivision: Part of 23-140-50, 155.82 acres - Henke 6/17/2015 857,144.00 - - 833,409.00 (Raymond Twp) - Subdivision: Part of Sec. 23., Less Gust Sub and Jason Sub - - - 339,071.00 - - 339,071.00 - - 339,071.00 - - 339,071.00 - - 399,071.00 - - 399,071.00 - - 399,071.00 - -	NW 1/4 36-141-50 - Monson		943,560.05	-	-	-	943.560.05	
SW 1/4-11-140-50 - Hoglund 7/21/2014 989,706.03 - - 989,706.03 NW 1/4 14-140-50 - Hoglund 10/23/2014 948,782.22 - - 948,782.22 SW 1/4 2-140-50 - Rust 10/29/2014 955,901.00 - - 955,901.00 2-140-50 S 1/2 of NW 1/4 & Lot 4A - Pile 3/4/2015 594,108.00 - - 956,901.00 Fercho Family Farms, 3/25/2015 464,600.00 - - 464,600.00 W 1/2 NW 1/4 2-141-49 - Heiden 4/24/2015 433,409.00 - - 433,409.00 (Raymond Twp) - Subdivision: Part of 23-140-50, 155.82 acres - Henke 6/17/2015 857,144.00 - - 433,409.00 T140N R50W - Henke 6/17/2015 339,071.00 - - 339,071.00 T141VH N14 160.00 AC **12-31-98 COMB FRM 44-0000-00580-000 & - - - 291,840.00 15-141-49 NW1/4 160.00 AC **12-31-98 COMB FRM 44-0000-00580-000 & - - - 291,840.00 64-0000-02720-000 - Liston (Condemnation) 11/10/2016 1,221,931.50 - - 291,840.00 64-0000-02720-000 - Uistad				-	-	-		
NW 1/4 14-140-50 - Hoglund 10/23/2014 948,782.22 - - - 948,782.22 SW 1/4 2-140-50 - Rust 10/29/2014 955,901.00 - - - 955,901.00 2-140-50 S IV2 of NW 1/4 & Lot 4A - Pile 3/4/2015 594,108.00 - - - 595,901.00 2-140-50 S IV2 of NW 1/4 & Lot 4A - Pile 3/4/2015 594,108.00 - - - 6464,600.00 W 1/2 NW 1/4 2-141-49 - Heiden 4/24/2015 464,600.00 - - - 433,409.00 (Raymond Twp) - Subdivision: Part of 23-140-50, 155.82 acres - Henke 6/17/2015 857,144.00 - - - 433,409.00 (Raymond Twp) - Subdivision: Part of Sec. 23., Less Gust Sub and Jason Sub - - - - 339,071.00 - - - 339,071.00 - - - 339,071.00 - - - 339,071.00 - - - 948,782.22 - - - - 339,071.00 - - - - 339,071.00 - - - - - - - -				-	-	-		
SW 1/4 2-140-50 -Rust 10/29/2014 955,901.00 - - - 955,901.00 2-140-50 S 1/2 of NW 1/4 & Lot 4A - Pile 3/4/2015 594,108.00 - - - 594,108.00 Fercho Family Farms, 3/25/2015 464,600.00 - - - 464,600.00 W 1/2 NW 1/4 2-141-49 - Heiden 4/24/2015 433,409.00 - - 463,400.00 (Raymond Twp) - Subdivision: Part of 23-140-50, 155.82 acres - Henke 6/17/2015 857,144.00 - - 857,144.00 (Raymond Twp) - Subdivision: Part of Sec. 23., Less Gust Sub and Jason Sub - - - 339,071.00 - - 339,071.00 - - 339,071.00 - - 291,840.00 - - 291,840.00 - - 291,840.00 - - 291,840.00 - - 291,840.00 - - 291,840.00 - - 291,840.00 - - 291,840.00 - - 291,840.00 - - 291,840.00 - -		10/23/2014		-	-	-		
2-140-50 S 1/2 of NW 1/4 & Lot 4A - Pile 3/4/2015 594,108.00 - - - 594,108.00 Fercho Family Farms, 3/25/2015 464,600.00 - - - 464,600.00 W 1/2 NW 1/4 2-141-49 - Heiden 3/25/2015 464,600.00 - - - 464,600.00 (Raymond Twp) - Subdivision: Part of 23-140-50, 155.82 acres - Henke 6/17/2015 857,144.00 - - 837,144.00 (Raymond Twp) - Subdivision: Part of Sec. 23., Less Gust Sub and Jason Sub 6/17/2015 339,071.00 - - - 339,071.00 15-11-49 NW 1/4 160.00 AC **12-31-98 COMB FRM 44-0000-00580-000 & 4/24/2017 291,840.00 - - - 291,840.00 64-0000-00570-000 - Larson Trust (Nygren) 6/20/2017 291,840.00 - - 291,840.00 64-0000-02720-000 - Ulstad (Condemnation) 11/10/2016 1,221,931.50 - - 1,221,931.50 Peter Biegler, Jr - OIN 9748 7/17/2017 250,185.00 3,175.00 253,360.00	-			-	-	-		
Fercho Family Farms, 3/25/2015 464,600.00 - - - 464,600.00 W 1/2 NW 1/4 2-141-49 - Heiden 4/24/2015 433,409.00 - - - 433,409.00 (Raymond Twp) - Subdivision: Part of 23-140-50, 155.82 acres - Henke 6/17/2015 857,144.00 - - - 433,409.00 (Raymond Twp) - Subdivision: Part of Sec. 23., Less Gust Sub and Jason Sub - - - 87,144.00 T140N R50W - Henke 6/17/2015 339,071.00 - - - 339,071.00 15-141-49 NW1/4 160.00 AC **12-31-98 COMB FRM 44-0000-00580-000 & 44-0000-00570-000 - Larson Trust (Nygren) 6/20/2017 291,840.00 - - - 291,840.00 64-0000-02720-000 - Ulstad (Condemnation) 11/10/2016 1,221,931.50 - - 1,221,931.50 Peter Biegler, Jr - OIN 9748 7/17/2017 250,185.00 3,175.00 253,360.00	2-140-50 S 1/2 of NW 1/4 & Lot 4A - Pile			-	-	-		
W 1/2 NW 1/4 2-141-49 - Heiden 4/24/2015 433,409.00 - - - 433,409.00 (Raymond Twp) - Subdivision: Part of 23-140-50, 155.82 acres - Henke 6/17/2015 857,144.00 - - - 433,409.00 T140N R50W - Henke 6/17/2015 339,071.00 - - - 339,071.00 15.141-49 NW1/4 160.00 AC **12-31-98 COMB FRM 44-0000-00580-000 & - - - 291,840.00 64-0000-02720-000 - Larson Trust (Nygren) 6/20/2017 291,840.00 - - - 291,840.00 64-0000-02720-000 - Ulstad (Condemnation) 11/10/2016 1,221,931.50 - - - 1,221,931.50 Peter Biegler, Jr - OIN 9748 7/17/2017 250,185.00 - 3,175.00 253,360.00	Fercho Family Farms,			-	-	-		
(Raymond Twp) - Subdivision: Part of 23-140-50, 155.82 acres - Henke (Raymond Twp) - Subdivision: Part of Sec. 23., Less Gust Sub and Jason Sub 6/17/2015 857,144.00 - - 857,144.00 T140N R50W - Henke 15-141-49 NW1/4 160.00 AC **12-31-98 COMB FRM 44-0000-00580-000 & 44-0000-00570-000 - Larson Trust (Nygren) 6/17/2015 339,071.00 - - 291,840.00 64-0000-02720-000 - Ulstad (Condemnation) 11/10/2016 1,221,931.50 - - 291,840.00 Peter Biegler, Jr - OIN 9748 7/17/2017 250,185.00 - - 1,221,931.50				-	-	-		
(Raymond Twp) - Subdivision: Part of Sec. 23., Less Gust Sub and Jason Sub 6/17/2015 339,071.00 - - 339,071.00 15-141-49 NW1/4 16.00 AC **12-31-98 COMB FRM 44-0000-00580-000 & 44-0000-00570-000 - Larson Trust (Nygren) 6/20/2017 291,840.00 - - 291,840.00 64-0000-02720-000 - Ulstad (Condemnation) 11/10/2016 1,221,931.50 - - 1,221,931.50 Peter Biegler, Jr - OIN 9748 7/17/2017 250,185.00 - 3,175.00 253,360.00				-	-	-		
15-141-49 NW1/4 160.00 AC **12-31-98 COMB FRM 44-0000-00580-000 & 44-0000-00570-000 - Larson Trust (Nygren) 6/20/2017 291,840.00 - - 291,840.00 64-0000-02720-000 - Ulstad (Condemnation) 11/10/2016 1,221,931.50 - - 1,221,931.50 Peter Biegler, Jr - OIN 9748 7/17/2017 250,185.00 - 3,175.00 253,360.00								
44-0000-00570-000 - Larson Trust (Nygren) 6/20/2017 291,840.00 - - - 291,840.00 64-0000-02720-000 - Ulstad (Condemnation) 11/10/2016 1,221,931.50 - - 1,221,931.50 Peter Biegler, Jr - OIN 9748 7/17/2017 250,185.00 - 3,175.00 253,360.00		6/17/2015	339,071.00	-	-	-	339,071.00	
Peter Biegler, Jr - OIN 9748 7/17/2017 250,185.00 3,175.00 - 253,360.00	44-0000-00570-000 - Larson Trust (Nygren)			-	-	-		
				-	-	-		
19-141-49 NE 1/4 A 160.00 - Schoenberg Farms 7/18/2017 3,470,167.12 - - 3,470,167.12	-			-	3,175.00	-		
	19-141-49 NE 1/4 A 160.00 - Schoenberg Farms	7/18/2017	3,470,167.12	-	-	-	3,470,167.12	

FM Metropolitan Area Flood Risk Management Project Lands Expense - Life To Date As of June 30, 2019

Property Address	Purchase Date	Purchase Price	Earnest Deposit	Relocation Assistance	Sale Proceeds	Total
SHEY RIV - Chose	7/28/2017	60,128.07	-	-	-	60,128.07
W 1/2d 1/2 10-141-49 & NW 1/4 10-141-49 - Larson Family Farm Trust	8/1/2017	1,402,847.99	-	-	-	1,402,847.99
S1/2 W1/2 NW1/4 - Conyers	8/3/2017	33,150.00	-	-	-	33,150.00
27th St SE, between 169th Ave SE and I-29 - Nelson	8/3/2017	1,024,189.50	-	-	-	1,024,189.50
Meridian, Cass County, ND - Heiden Family, LLLP	8/4/2017	1,326,882.11	-	-	-	1,326,882.11
2368 173rd Ave SE & Rural Land Part of SE1/4 35-142-49, Wiser, ND - Kevin &						
Pamela Heiden	8/4/2017	614,439.02	-	-	-	614,439.02
20-141-49 SW 1/4 A 160.00 - Lloyd & Alice Amundson	8/9/2017	123,563.38	-	-	-	123,563.38
5251 174 1/2 Ave SE, Pleasant Township, ND 58047	8/18/2017	254,354.28	-	-	-	254,354.28
35-142-49 SW 1/4 A 160.00 - Burley OIN 1218	8/31/2017	167,091.47	-	-	-	167,091.47
S-1/2 of N1/2 of Section 36-142-49, Wayne & Gary Ohnstad_OIN 1223	12/13/2017	200,135.00	-	-	-	200,135.00
2-141-49 S 1/2 OF NE 1/4 & N 1/2 OF SE 1/4	12/20/2017	251,668.74	-	-	-	251,668.74
County Rd 32 between 167th Ave SE and 169th Ave SE, 25-141-50 NE 1/4	1/19/2018	831,853.08	-	-	-	831,853.08
County Rd 32 between 167th Ave SE and 169th Ave SE, 30-141-50 NW 1/4	3/23/2018	831,535.25		-	-	831,535.25
NE 1/4 Section 14 Township 140 North of Range 50 West of 5th Principle						
Meridian LESS the East 85 feet of said NE Quarter	2/22/2018	707,530.88	-	-	-	707,530.88
East Half (E1/2), Section 3 Township 141 North, Range 49 West	5/18/2017	733,126.76	-	-	-	733,126.76
NE Quarter of NE Quarter of Section 33 Township 138 North of Range 49	1/7/2019	587,650.00	-	-	-	587,650.00
Land Purchases						
Hayden Heights Land, West Fargo ND Lot 4, Block 4, ND R-2 Urban Renewal Addition, Fargo ND - Professional	10/12/2012	484,016.00	-	-	(730,148.14)	(246,132.14)
Associates	E /4 4/004E	20,000,00				20,000,00
BNSF Railway Company	5/14/2015	39,900.00	-	-	-	39,900.00
	10/28/2015	27,000.00	-	-	-	27,000.00
City of Fargo - OIN 2366 & OIN 2367	3/9/2017	1,022,533.30	-	-	-	1,022,533.30
Edwin and Margaret Ployhart OIN 8852	4/5/2017	5,121.18	-	-	-	5,121.18
Arthur Mathison RT OIN 1994	5/19/2017	750.00	-	-	-	750.00
Ideal Ag Corp OIN 9789 / 9790	5/25/2017	30,120.68	-	-	-	30,120.68
OIN 1195 / 1196 - Mark Thorson	9/15/2017	203,678.32	-	-	-	203,678.32
Block 1 W. Shorr Subdivision of Eagle Township (Lots	2/20/2010	2 205 002 02				2 205 002 22
1,2,3,4,5,10,11,12,13,14,15,16) NE Quarter of section 28 in Township 138 North of Range 49 West of the 5th	2/28/2019	3,395,663.23	-	-	-	3,395,663.23
Principle Meridian less the South 67 feet of the North 100 feet of the NE Quarter of						
section 28 Township 138 North of Range 49 West of 5th Principle Meridian,						
Auditors Lot 1 and East 33 feet	1/10/2019	2,158,545.00	-	-	-	2,158,545.00
Auditor's Lots 2, 3, 5 of the Southeast Quarter of Section 34, Township 138 North	10/0/0010	704.054.50				704 054 50
of Range 49 West	12/8/2018	724,254.52	-	-	-	724,254.52
The West One Half of the Southwest Quarter of the Southwest Quarter of Section Nine, Township 137, Range 49 West of the 5th Principle Meridian	1/9/2010	200 120 00				200 120 00
Southwest Quarter of Section 2 Township 141 North Range 49 West of the 5th	1/8/2019	200,120.00	-	-	-	200,120.00
Principle Meridian	2/13/2019	336,646.65	-	-	-	336,646.65
Southeast Quarter of Section 27, Township 140 North Range 50 Railroad Outlot #3 situated in Sections 6 and 7, Township 139 North of Range 48	2/25/2019	825,430.39	-	-	-	825,430.39
West of the 5th Principal Meridian	5/30/2019	8,072.00	-	-	-	8,072.00
	_	98.952.406.17		34.657.858.12	(1.107.856.01)	132,502,408,28

98,952,406.17 - 34,657,858.12 (1,107,856.01) 132,502,408.28 (32,000.00) 10,000.00 Property Management Expense 2,098,734.49

Grand Total \$ 134,601,142.77

FM Metropolitan Area Flood Risk Management Project In-Town Levee Work as of June 30, 2019

Vcode #	Vendor Name	Descriptions	С	ontract Amount		Amount Paid
V02801	Industrial Builders	WP42.A2 - 2nd Street North Pump Station	\$	8,696,548.46	\$	8,696,548.46
V02802	Terracon Consulting	WP-42 (In Town Levees) Materials Testing	\$	909,149.49	\$	840,105.41
V02803	Consolidated Communications	2nd Street Utility Relocation	\$	1,178,781.73	\$	1,178,781.73
V02804	702 Communications	2nd Street Utility Relocation	\$	266,892.07	\$	266,892.07
VODBOE	165	WP-42A.1/A.3 - 4th St Pump Station & Gatewell and 2nd St	¢	17 610 007 10	¢	17 500 170 16
V02805	ICS	Floodwall S	\$	17,612,237.19	\$	17,500,178.16
V02806	HMG	WP42 - Services During Construction	\$	6,130,655.82	\$	5,501,483.40
V02807	CCJWRD	In-Town Levee Work	\$	5,886,140.36	\$	5,886,140.36
V02808	City of Fargo	Relocation of fiber optic along 2nd Street North	\$	397,906.52	\$	397,906.52
V02809	AT&T	2nd Street Utility Relocation	\$	586,269.60	\$	586,269.60
V02811	Xcel Energy	2nd Street & 4th Street Utility Relocations	\$	769,791.73	\$	769,791.73
V02812	Industrial Builders	WP-42F.1S - 2nd Street North Floodwall, South of Pump Station	\$	16,720,591.15	\$	16,720,591.15
V02813	Landwehr Construction	Park East Apartments Demolition	\$	1,169,651.74	\$	1,169,651.74
V02814	Primoris Aevenia	2nd Street Utility Relocation	\$	16,230.00	\$	16,230.00
V02815	Centurylink Communications	2nd Street Utility Relocation	\$	2,660,937.92	\$	2,660,937.92
V02816	Landwehr Construction	WP-42C.1 - In-Town Levees 2nd Street/Downtown Area Demo	\$	907,999.08	\$	907,999.08
V02817	Reiner Contracting, Inc	WP-42H.2 - El Zagal Area Flood Risk Management	\$	1,599,646.21	\$	1,599,646.21
V02818	Industrial Builders	WP-42I.1 - Mickelson Levee Extension	\$	738,880.50	\$	738,880.50
V02819	Industrial Builders	WP42F.1N - 2nd Street North	\$	13,362,906.82	\$	13,362,906.82
V02820	CH2M Hill	WP42 - Construction Management Services	\$	851,775.30	\$	851,775.30
V02821	Hough Incorporated	WP42F.2 - 2nd Street South	\$	1,639,524.33	\$	1,639,524.33
V02822	City of Fargo	COF - 2016 O&M on Lifts	\$	76,434.40	\$	76,434.40
1/22222	Hoffman & McNamara Nursery		•	400 500 00	•	
V02823	& Lan	WP-42G General Landscaping and Planting	\$	486,502.29	\$	464,141.16
V02824	City of Fargo	COF – In-Town Flood Protection Debt Payments	\$	11,236,420.00	\$	11,236,420.00
V01703	Various	In-Town Property Purchases	\$	39,439,841.73	\$	38,193,355.71
V02825	Industrial Builders	WP-42E - 2nd Street South and Main Avenue Flood Mitigation	\$	8,493,563.44	\$	2,017,259.75
V05401	City of Fargo	FM15F2 - Harwood, Hackberry & River Drive - Demo/ Levee	\$	749,375.28	\$	749,375.28
V05402	City of Fargo	FM15K1 - Rosewood Addition - Demo/Levee/Floodwall	\$	2,622,612.82	\$	2,622,612.82
V05403	City of Fargo	HD18A1 - Oakcreek, Copperfield & University - Demo	\$	95,083.25	\$	95,083.25
			\$	145,302,349.23	\$	136,746,922.86

Fargo-Moorhead Metropolitan Area Flood Risk Management Project State Water Commission Funds Reimbursement Worksheet Fargo Flood Control Project Costs - HB1020 & SB2020

Time Period for This Request: May 1, 2019 - May 31, 2019 - OHB Related Costs

Drawdown Request No: 91 Reguested Amount:	\$ 88,136.44
	\$ 00,130.44
Total Funds Expended This Period:	176,272.87
SB 2020 Matching Requirements	50%
Total Funds Requested at 50% Match	88,136.44

88,136.44

Total Funds Requested:

ummary of State Funds Appropriated			
Appropriations from 2009 Legislative Session		\$	45,000,000
Appropriations from 2011 Legislative Session			30,000,000
Appropriations from 2013 Legislative Session			100,000,000
Appropriations from 2015 Legislative Session			69,000,000
Appropriations from 2015 Legislative Session - Interior Flood Control			60,000,000
Appropriations from 2017 Legislative Session			66,500,000
Anticipated appropriations to be funded in 2019 Legislative Session	66,500,000		
Anticipated appropriations to be funded in 2021 Legislative Session	66,500,000		
Anticipated appropriations to be funded in 2023 Legislative Session	66,500,000		
otal State Funds	199,500,000		370,500,000
Less: Payment #1 through #35 - City of Fargo			(55,510,209.00)
Less: Payment #1 - Cass County			(136,039.36)
Less: Payment #1 through #7 - Interior Flood Control			(60,000,000.00)
Less: Payment #1 through #28 - FM Diversion Authority			(38,049,107.00)
Less: Payment #29 through #75 - FM Metro Area Flood Risk Management F	Project		(93,470,290.00)
Less: Payment #76 - FM Metro Area Flood Risk Management Project			(433,312.97)
Less: Payment #77 - FM Metro Area Flood Risk Management Project			(11,892.35)
Less: Payment #78 - FM Metro Area Flood Risk Management Project			(244,521.99)
Less: Payment #79 - FM Metro Area Flood Risk Management Project			(255,691.15)
Less: Payment #80 - FM Metro Area Flood Risk Management Project			(121,908.95)
Less: Payment #81 - FM Metro Area Flood Risk Management Project			(105,433.98)
Less: Payment #82 - FM Metro Area Flood Risk Management Project			(135,130.77)
Less: Payment #83 - FM Metro Area Flood Risk Management Project			(13,901.70)
Less: Payment #84 - FM Metro Area Flood Risk Management Project			(558,592.20)
Less: Payment #85 - FM Metro Area Flood Risk Management Project			(229,746.00)
Less: Payment #86 - FM Metro Area Flood Risk Management Project			(6,421,825.21)
Less: Payment #87 - FM Metro Area Flood Risk Management Project			(59,863.29)
Less: Payment #88 - FM Metro Area Flood Risk Management Project			(6,650,000.00)
Less: Payment #89 - FM Metro Area Flood Risk Management Project			(973,992.33)
Less: Payment #90 - FM Metro Area Flood Risk Management Project			(1,294,793.15)
Less: Payment #91 - FM Metro Area Flood Risk Management Project			(88,136.44)
otal Funds Reimbursed			(264,764,387.84)
otal State Fund Balances Remaining		1	05,735,612.17

Less Match Head on Daymont #1 through #25 City of Forms	
Less: Match Used on Payment #1 through #35 - City of Fargo	(41,506,620)
Less: Match used on Payment #1 - Cass County	(136,039)
Less: Match Used on Payment #1-28 - FM Diversion Authority	(11,052,710)
Less: Match Used on Payment #29 - 75 - FM Metro Area Flood Risk Management Project	(22,172,839)
Less: Match Used on Payment #82 - FM Diversion Authority	(135,131)
Less: Match Used on Payment #83 - FM Diversion Authority	(13,902)
Less: Match Used on Payment #84 - FM Diversion Authority	(558,592)
Less: Match Used on Payment #85 - FM Diversion Authority	(229,746)
Less: Match Used on Payment #86 - FM Diversion Authority	(6,421,825)
Less: Match Used on Payment #87 - FM Diversion Authority	(59,863)
Less: Match Used on Payment #89 - FM Diversion Authority	(527,365)
Less: Match Used on Payment #90 - FM Diversion Authority	(355,580)

Item 10b.

Finance Committee Bills from July 2019

Vendor	Description	
Cass County Joint Water Resource District	Diversion Bills	\$ 2,764,149.80
Dorsey & Whitney	Legal services rendered through May 31, 2019	\$ 90,977.00
Ohnstad Twichell, P.C.	Professional services rendered	\$ 100,982.58

Total Bills Received through July 19, 2019

\$ 2,956,109.38



Cass County Joint Water Resource District

July 3, 2019

Greetings:

Diversion Authority P.O. Box 2806 Fargo, ND 58108-2806

Dan Jacobson Chairman West Fargo, North Dakota

Rodger Olson Manager Leonard, North Dakota

Ken Lougheed Manager Gardner, North Dakota

Jacob Gust Manager Fargo, North Dakota

Ken Pawluk Manager Fargo, North Dakota RE: Metro Flood Diversion Project Oxbow-Hickson-Bakke Ring Levee Project In-Town Levees Project

Enclosed please find copies of bills totaling \$2,764,149.80 regarding the above referenced projects. The breakdown is as follows:

Metro Flood Diversion	\$2,760,085.97
DPAC	799.50
Oxbow-Hickson-Bakke Ring Levee	2,865.00
In-Town Levees	399.33

At this time, we respectfully request 100% reimbursement as per the Joint Powers Agreement between the City of Fargo, Cass County and Cass County Joint Water Resource District dated June 1, 2015.

If you have any questions, please feel free to contact us. Thank you.

Sincerely,

CASS COUNTY JOINT WATER RESOURCE DISTRICT

L.M au

Carol Harbeke Lewis Secretary-Treasurer

Secretary-Treasurer

West Fargo, ND 58078-1301

Carol Harbeke Lewis

701-298-2381 FAX 701-298-2397 wrd@casscountynd.gov casscountynd.gov Enclosures

		MÊ	TRO FLOOD DI	VERSION RIGHT (E ENTRY/LAND ACOL	JISITION COST SHARE INVOICES	7/2/19
Invoice	Invoice	Invoice		Project		SISTION COST SHARE INVOICES	112/10
Paid	Date	No.		No.	Amount	Vendor	Description
5/23/2019	5/23/2019			,,,,,,,,,,,,,,,,,,,,,,,,,,,,,,,,,,,,,,,	776,622.28	The Title Company	Property purchase Carrie Sauvaguea etal (OIN 2372)
6/13/2019	6/3/2019			197007	55.00	Ohnstad Twichell, P.C.	Legal-ROW Certificates
6/13/2019	6/3/2019			160007	877.50	Ohnstad Twichell, P.C.	Legal-Diversion Authority Agreement - Drains
6/13/2019	6/3/2019	162672		130007	13,004.92	Ohnstad Twichell, P.C.	Legal-Diversion ROW Acquisition
6/13/2019	6/3/2019			197007	2,246.73	Ohnstad Twichell, P.C.	Legal-Right of Entry - I29 Grade Raise
6/13/2019	6/3/2019			197007	986.00	Ohnstad Twichell, P.C.	Legal-ROW Wild Rice Structure
6/13/2019	6/3/2019			187007	88.00	Ohnstad Twichell, P.C.	Legal-Diversion - Southern Embankment
6/13/2019	6/3/2019			170007	3,984.00	Ohnstad Twichell, P.C.	Legal-Upstream Mitigation Area
6/13/2019	6/3/2019	162680		160007	9,865.00	Ohnstad Twichell, P.C.	Legal-Channel Phase I
6/13/2019	6/3/2019	162681		160007	6,586.00	Ohnstad Twichell, P.C.	Legal-Channel Phase II
6/13/2019	6/3/2019			160007		Ohnstad Twichell, P.C.	Legal-Channel Phase III
6/13/2019	6/3/2019			160007	804.00	Ohnstad Twichell, P.C.	Legal-Basin Project 2009 - Inlet Structure
6/13/2019	6/3/2019			90007	2,008.50	Ohnstad Twichell, P.C.	Legal-Basin Project 2009
6/13/2019	6/6/2019			187007	2,464.00	Ohnstad Twichell, P.C.	Legal-Bio/GEO Easements
6/13/2019	5/30/2019			2004		Houston-Moore Group	Engineering - Project Mamt, ROW Services & Relocation Assistance
6/13/2019	5/3/2019			R12.00049		Ulteig Engineers	Engineering-Task Order 2, Proj Mgmt, ROW Services
6/13/2019	5/30/2019				33,000.00	Crown Appraisals, Inc.	Appraisals
6/13/2019	6/11/2019				32,807.50	Compass Land Consultants, Inc.	Appraisals
6/13/2019		124-2019-0067			16,365.00	Integra Realty Resources	Appraisals
6/13/2019		124-2019-0079			11,250.00	Integra Realty Resources	Appraisals
6/13/2019	6/5/2019				188.55	Red River Valley Coop Power Assoc	Service to 16678 3rd St S Moorehead
6/13/2019	5/25/2019				27.00	Cass Rural Water Users District	service to 4848 Cty Rd 81
6/13/2019	6/6/2019						
6/13/2019	6/6/2019				44.93	Cass County Electric Cooperative Cass County Electric Cooperative	Service to 4510 112 Av S
6/13/2019	6/6/2019				29.61		Service to 16657 38th St SE
6/13/2019	6/6/2019					Cass County Electric Cooperative	Service to 17465 49 St S
6/13/2019	6/6/2019				41.26	Cass County Electric Cooperative	Service to 17471 49 St S
6/13/2019	6/6/2019		·		107.66	Cass County Electric Cooperative	Service to 17474 52nd St SE
6/13/2019	6/6/2019				55.61	Cass County Electric Cooperative	Service to 17474 52nd St SE Garage
6/26/2019	6/26/2019				143.51	Cass County Electric Cooperative	Service to 17568 Pfiffer Dr
6/27/2019	6/13/2019			170007	1,697,063.17	The Title Company	purchase Red River Trust property (OIN 540, 542, 543, 561-562)
				170007	3,953.00	Ohnstad Twichell, P.C.	Legal-Sauvageau Eminent Domain (224)
6/27/2019	6/19/2019				608.00	Larkin Hoffman	Legal-V Anderson/Prairie Scale Systems
6/27/2019		124-2019-0069		· · · · · · · · · · · · · · · · · · ·	38,180.00	Integra Realty Resources	Appraisals
6/27/2019	6/14/2019				23,500.00	Crown Appraisals, Inc.	Appraisals
6/27/2019	5/31/2019			3283-00		ProSource Technologies LLC	Proj Mgmt, Acquisition, and Bio-Geo Services
6/27/2019	6/17/2019				46.27	Cass County Electric Cooperative	Service to 5021 171 Ave SE
6/27/2019	6/26/2019	292			423.72	Cass County Treasurer	weed spraying at the Diversion inlet
				Total	2,760,085.97		
			DIVERSION PF		IENT DISTRICT (DPAC) INVOICES	
Invoice	Invoice	Invoice		Project			
Paid	Date	No.		No.	Amount	Vendor	Description
6/13/2019	6/3/2019	162670		120007	799.50	Ohstad Twichell, P.C.	Legal-Diversion Project, Assessment District
				Total	799.50		
				N-HICKSON-BAKK	E RING LEVEE INVOID	ES	
				Project			
Invoice	Invoice	Invoice	Purchase	FIDJect			
Paid	Date	No.	Order No.	No.	Amount	Vendor	Description
		No.	Order No.		Amount 2,457.00		Description Legal-Oxbow-Hickson-Bakke Levee project
Paid	Date	No. 162673	Order No.	No.	2,457.00	Ohnstad Twichell, P.C.	Legal-Oxbow-Hickson-Bakke Levee project
Paid 6/13/2019	Date 6/3/2019	No. 162673 20212	Order No.	No. 160007	2,457.00 204.00	Ohnstad Twichell, P.C. ProSource Technologies	Legal-Oxbow-Hickson-Bakke Levee project Oxbow area work order - relocation
Paid 6/13/2019 6/13/2019	Date 6/3/2019 4/30/2019	No. 162673 20212	Order No.	No. 160007 2830-00	2,457.00	Ohnstad Twichell, P.C.	Legal-Oxbow-Hickson-Bakke Levee project
Paid 6/13/2019 6/13/2019	Date 6/3/2019 4/30/2019	No. 162673 20212	Order No.	No. 160007 2830-00	2,457.00 204.00 204.00	Ohnstad Twichell, P.C. ProSource Technologies	Legal-Oxbow-Hickson-Bakke Levee project Oxbow area work order - relocation
Paid 6/13/2019 6/13/2019	Date 6/3/2019 4/30/2019	No. 162673 20212	Order No.	No. 160007 2830-00 2830-00	2,457.00 204.00 204.00	Ohnstad Twichell, P.C. ProSource Technologies	Legal-Oxbow-Hickson-Bakke Levee project Oxbow area work order - relocation
Paid 6/13/2019 6/13/2019	Date 6/3/2019 4/30/2019	No. 162673 20212	Order No.	No. 160007 2830-00 2830-00 Total	2,457.00 204.00 204.00 2,865.00	Ohnstad Twichell, P.C. ProSource Technologies	Legal-Oxbow-Hickson-Bakke Levee project Oxbow area work order - relocation
Paid 6/13/2019 6/13/2019	Date 6/3/2019 4/30/2019	No. 162673 20212	Order No.	No. 160007 2830-00 2830-00 Total IN-TOWN LEV	2,457.00 204.00 204.00	Ohnstad Twichell, P.C. ProSource Technologies	Legal-Oxbow-Hickson-Bakke Levee project Oxbow area work order - relocation
Paid 6/13/2019 6/13/2019 6/27/2019	Date 6/3/2019 4/30/2019 5/31/2019	No. 162673 20212 20315 	Order No.	No. 160007 2830-00 2830-00 Total IN-TOWN LEV Project	2,457.00 204.00 204.00 2,865.00 EES INVOICES	Ohnstad Twichell, P.C. ProSource Technologies ProSource Technologies	Legal-Oxbow-Hickson-Bakke Levee project Oxbow area work order - relocation Oxbow area work order - relocation
Paid 6/13/2019 6/13/2019 6/27/2019 	Date 6/3/2019 4/30/2019 5/31/2019	No. 162673 20212 20315 	Order No.	No. 160007 2830-00 2830-00 Total IN-TOWN LEV	2,457.00 204.00 204.00 2,865.00 EES INVOICES Amount	Ohnstad Twichell, P.C. ProSource Technologies ProSource Technologies Vendor	Legal-Oxbow-Hickson-Bakke Levee project Oxbow area work order - relocation Oxbow area work order - relocation Dxbow area work order - relocation Description
Paid 6/13/2019 6/13/2019 6/27/2019 	Date 6/3/2019 4/30/2019 5/31/2019 Invoice Date 5/30/2019	No. 162673 20212 20315 Invoice No. 640044520	Order No.	No. 160007 2830-00 2830-00 Total IN-TOWN LEV Project	2,457.00 204.00 204.00 2,865.00 EES INVOICES Amount 121.80	Ohnstad Twichell, P.C. ProSource Technologies ProSource Technologies Vendor Vendor Xcel Energy	Legal-Oxbow-Hickson-Bakke Levee project Oxbow area work order - relocation Oxbow area work order - relocation Dxbow area work order - relocation Description Electric service to 419 3rd St N
Paid 6/13/2019 6/13/2019 6/27/2019 	Date 6/3/2019 4/30/2019 5/31/2019 Invoice	No. 162673 20212 20315 	Order No.	No. 160007 2830-00 2830-00 Total IN-TOWN LEV Project	2,457.00 204.00 204.00 2,865.00 EES INVOICES Amount 121.80 159.33	Ohnstad Twichell, P.C. ProSource Technologies ProSource Technologies Vendor Vendor Xcel Energy Xcel Energy	Legal-Oxbow-Hickson-Bakke Levee project Oxbow area work order - relocation Oxbow area work order - relocation Oxbow area work order - relocation Description Electric service to 419 3rd St N Gas service to 419 3rd St N
Paid 6/13/2019 6/13/2019 6/27/2019 6/27/2019 Invoice Paid 6/13/2019 6/13/2019	Date 6/3/2019 4/30/2019 5/31/2019 5/31/2019 Date 5/30/2019 5/30/2019	No. 162673 20212 20315 1000000	Order No.	No. 160007 2830-00 2830-00 Total IN-TOWN LEV Project	2,457.00 204.00 204.00 2,865.00 EES INVOICES Amount 121.80	Ohnstad Twichell, P.C. ProSource Technologies ProSource Technologies Vendor Vendor Xcel Energy	Legal-Oxbow-Hickson-Bakke Levee project Oxbow area work order - relocation Oxbow area work order - relocation Dxbow area work order - relocation Description Electric service to 419 3rd St N
Paid 6/13/2019 6/13/2019 6/27/2019 6/27/2019 Invoice Paid 6/13/2019 6/13/2019	Date 6/3/2019 4/30/2019 5/31/2019 5/31/2019 Date 5/30/2019 5/30/2019	No. 162673 20212 20315 	Order No.	No. 160007 2830-00 2830-00 Total IN-TOWN LEV Project No.	2,457.00 204.00 204.00 2,865.00 EES INVOICES Amount 121.80 159.33 118.20	Ohnstad Twichell, P.C. ProSource Technologies ProSource Technologies Vendor Vendor Xcel Energy Xcel Energy	Legal-Oxbow-Hickson-Bakke Levee project Oxbow area work order - relocation Oxbow area work order - relocation Oxbow area work order - relocation Description Electric service to 419 3rd St N Gas service to 419 3rd St N
Paid 6/13/2019 6/13/2019 6/27/2019 6/27/2019 Invoice Paid 6/13/2019 6/13/2019	Date 6/3/2019 4/30/2019 5/31/2019 5/31/2019 Date 5/30/2019 5/30/2019	No. 162673 20212 20315 	Order No.	No. 160007 2830-00 2830-00 Total IN-TOWN LEV Project	2,457.00 204.00 204.00 2,865.00 EES INVOICES Amount 121.80 159.33	Ohnstad Twichell, P.C. ProSource Technologies ProSource Technologies Vendor Vendor Xcel Energy Xcel Energy	Legal-Oxbow-Hickson-Bakke Levee project Oxbow area work order - relocation Oxbow area work order - relocation Oxbow area work order - relocation Description Electric service to 419 3rd St N Gas service to 419 3rd St N





MINNEAPOLIS OFFICE 612-340-2600

(Tax Identification No. 41-0223337)

STATEMENT OF ACCOUNT FOR PROFESSIONAL SERVICES

Fargo-Moorhead Flood Diversion Bd of Authority c/o Erik R. Johnson & Associates, Ltd. Attn: Erik Johnson 505 Broadway, Suite 206 Fargo, ND 58102 June 26, 2019 Invoice No. 3507498

Client-Matter No.: 491379-00001 Red River Diversion Project

For Legal Services Rendered Through May 31, 2019

INVOICE TOTAL

Total For Current Legal Fees	\$90,837.50
Total For Current Disbursements and Service Charges	\$139.50
Total For Current Invoice	\$90,977.00
Summary of Account	
*Prior Balance Due	\$68,556.50
Total Amount Due	\$159,533.50

*If payment has been submitted for prior balance due, please disregard.

For your convenience, please remit payment to the address below or we offer the option of remitting payment electronically by wire transfer. If you have any questions regarding this information, please contact the lawyer you are working with on this project or Dorsey's Accounts Receivable Department at 1-800-861-0760. Thank you.

Mailing Instructions: Dorsey & Whitney LLP P.O. Box 1680 Minneapolis, MN 55480-1680 Wire Instructions: U.S. Bank National Association 800 Nicollet Mall Minneapolis, MN 55402 (This account is only for Wire/ACH payments) ABA Routing Number: 091000022 Account Number: 1047-8339-8282 Swift Code: USBKUS44IMT

Please make reference to the invoice number

Service charges are based on rates established by Dorsey & Whitney. A schedule of those rates has been provided and is available upon request. Disbursements and service charges, which either have not been received or processed, will appear on a later statement

ALL INVOICES ARE DUE 30 DAYS FROM DATE OF INVOICE UNLESS OTHERWISE EXPRESSLY AGREED BY DORSEY & WHITNEY



Office of the City Attorney

City Attorney Erik R. Johnson

Assistant City Attorney Nancy J. Morris

July 10, 2019

Kent Costin Finance Director City of Fargo 225 4th Street North Fargo, ND 58102

Re: Metro Flood Diversion Project

Dear Kent:

I am enclosing a Summary Invoice dated June 26, 2019 from the Dorsey & Whitney Firm in Minneapolis for their professional services rendered through May 31, 2019 on the Metro Flood Diversion Project. If you have any questions, please feel free to contact me. Please remit payment directly to Dorsey Whitney.

Sincere

Erik R. Johnson

ERJ/lmw Enclosure cc: Bruce Grubb

囵

OHNSTAD TWICHELL, P.C. Attorneys at Law

P.O Box 458 West Fargo, ND 58078-0458 701-282-3249

To: Flood Diversion Board

P.O Box 2806 Fargo, ND 58108-2806 15-1395 JTS Invoice # 163570

Flood Diversion Board Bond Counsel Work - PPP

Date: July 15, 2019

	PROFESSIONAL SERVICES RENDERED		
	Hours	Rate	Totals
JTS	70.4	\$310.00	\$21,824.00
СММ	12.8	\$310.00	\$3,968.00
ADC	59.6	\$310.00	\$18,476.00
LDA	4	\$310.00	\$1,240.00
RGH	6.8	\$310.00	\$2,108.00
КЈВ	34.1	\$295.00	\$10,059.50
TJL	57.8	\$265.00	\$15,317.00
CBC	2.5	\$250.00	\$625.00
SRH	21	\$250.00	\$5,250.00
JRS	4.9	\$235.00	\$1,151.50
JDR	18.4	\$165.00	\$3,036.00
AJR	38.7	\$170.00	\$6,579.00
KJS	62.2	\$100.00	\$6,220.00
Total Fees:	393.2		\$95,854.00
Westlaw			\$1,820.82
AT&T			\$34.81
Travel			\$3,265.44
USB			\$7.51
Total Expenses:			\$5,128.58
Grand Total			\$100,982.58

		2019 Rates
JTS	John T. Shockley, Partner, Supervising Attorney	\$310.00
CMM	Christopher M. McShane, Partner	\$310.00
ADC	Andrew D. Cook, Partner	\$310.00
SNW	Sarah M. Wear, Partner	\$310.00
RGH	Robert G. Hoy, Partner	\$310.00
KJB	Katie J. Bertsch, Associate	\$295.00
TJL	Tyler J. Leverington, Associate	\$265.00
CBC	Calley B. Campbell, Associate	\$250.00
LWC	Lukas W. Croaker, Associate	\$260.00
SRH	Stephen R. Hanson, Associate	\$250.00
ABG	Bo Gruchala, Associate	\$250.00
JRS	J.R. Strom, Associate	\$235.00
CAS	Carol A. Stillwell, Paralegal	\$165.00
JDR	Joshua D. Roaldson, Paralegal	\$165.00
AJR	Andrea J. Roman, Paralegal	\$170.00
LRK	Lisa R. Kilde, Paralegal	\$160.00
CRA	Christie R. Axness, Paralegal	\$140.00
KJS	Kelsey J. Stock, Law Clerk	\$100.00

OHNSTAD TWICHELL, P.C.

WEST FARGO, NORTH DAKOTA 58078

COST ADVANCES BY US FOR YOUR ACCOUNT, FOR WHICH WE HAVE NOT

BEEN BILLED, WILL APPEAR ON YOUR NEXT STATEMENT.

Page 2 of 2

PROFESSIONAL SERVICES RENDERED

15-1395 JTS Invoice # 163570	Flood Diversion Board	Bond Counsel Work - PPP
FILE NUMBER	MATTER DESCRIPTION	INVOICE - TOTAL FEES
151395-1	General Topics (Includes General Governance Questions, Notices, etc.)	\$17,086.50
151395-2	Executive Director	\$1,584.00
151395-3	P3 Procurement	\$2,375.00
151395-4	Public Finance Issues	\$6,444.00
151395-5	Consultant Contract Review/Development	\$3,620.50
151395-6	Support of External Litigation Counsel	\$806.00
151395-7	Coordination with Member Entities	\$5,977.50
151395-8	MNDNR Permit Issues	\$5,161.00
151395-11	Legislative Interface/Lobbying Support	\$664.00
151395-12	USACE Interface/Questions	\$187.00
151395-13	Third Party Utility MOU's	\$20,047.50
151395-14	ICS Issues	\$20,613.00
151395-17	EPA WIFIA Loan	\$11,288.00
TOTAL		\$95,854.00